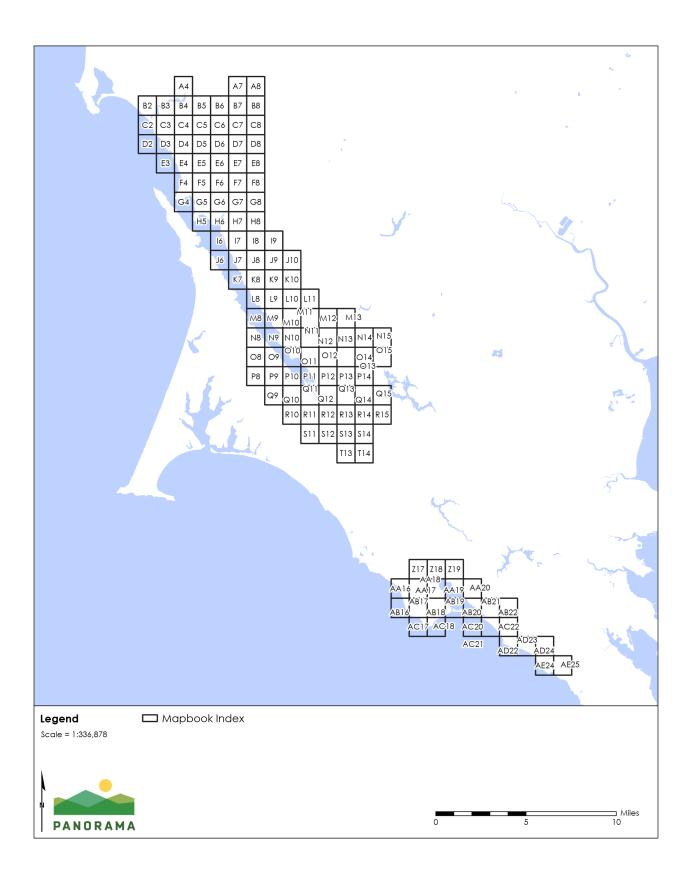
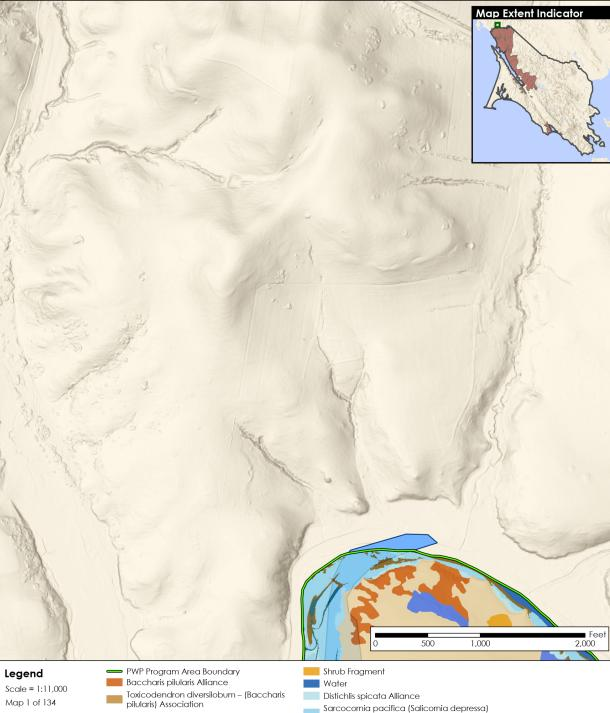
## Marin County Forest Health and Fire Resilience Public Works Plan Exhibit D: Fine-Scale Vegetation Maps







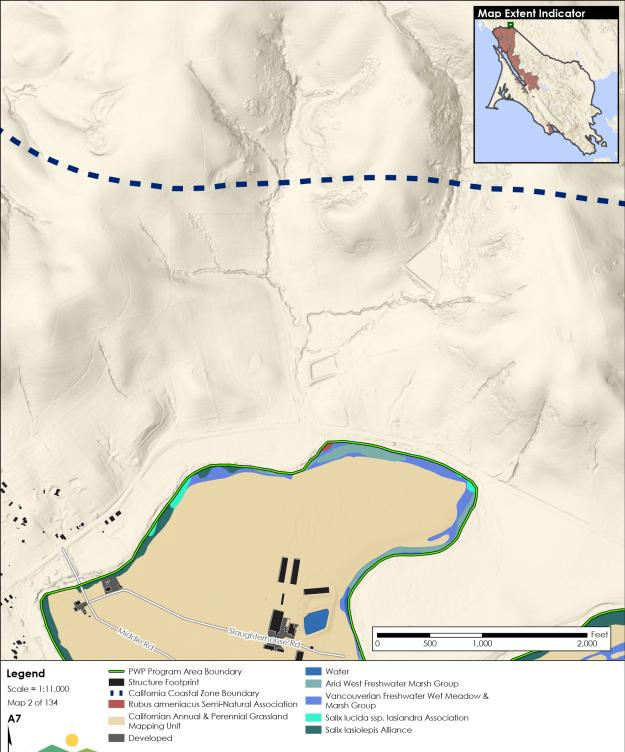
Channel
Mudflat/Dry Pond Bottom Mapping Unit

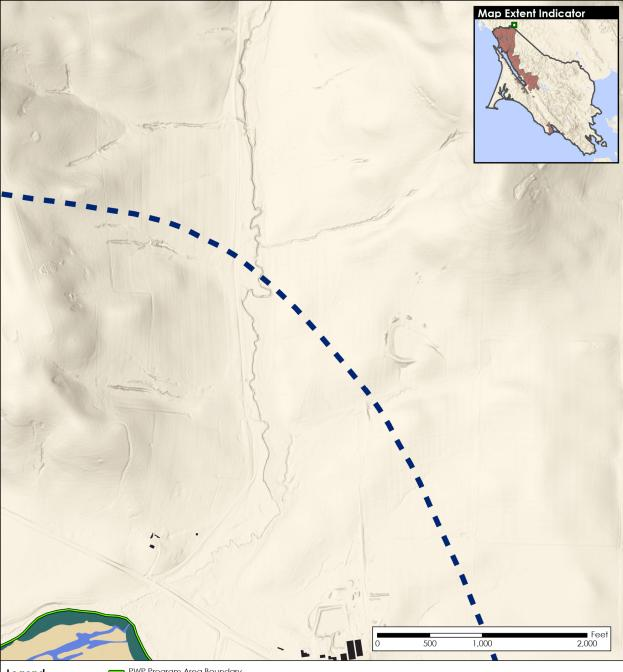
A4

PANORAMA

Vancouverian Freshwater Wet Meadow & Marsh Group Lake/Reservoir


Alliance





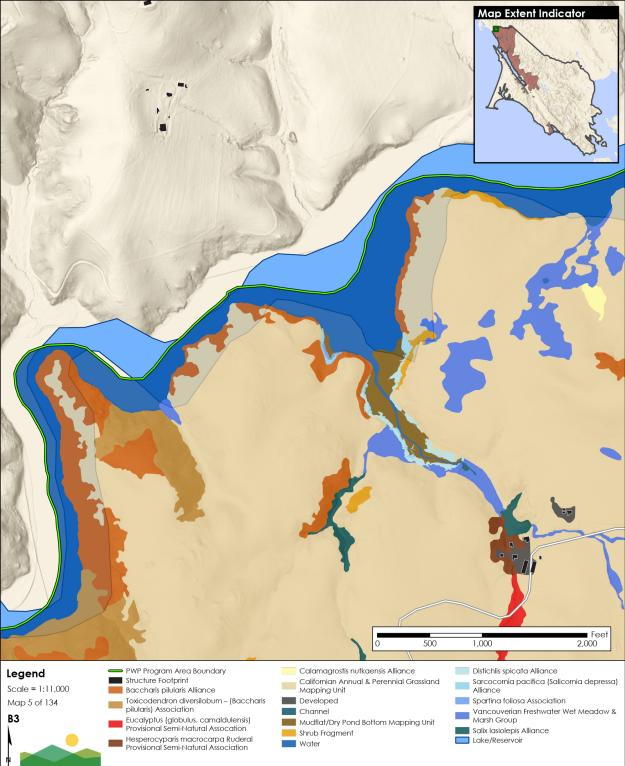




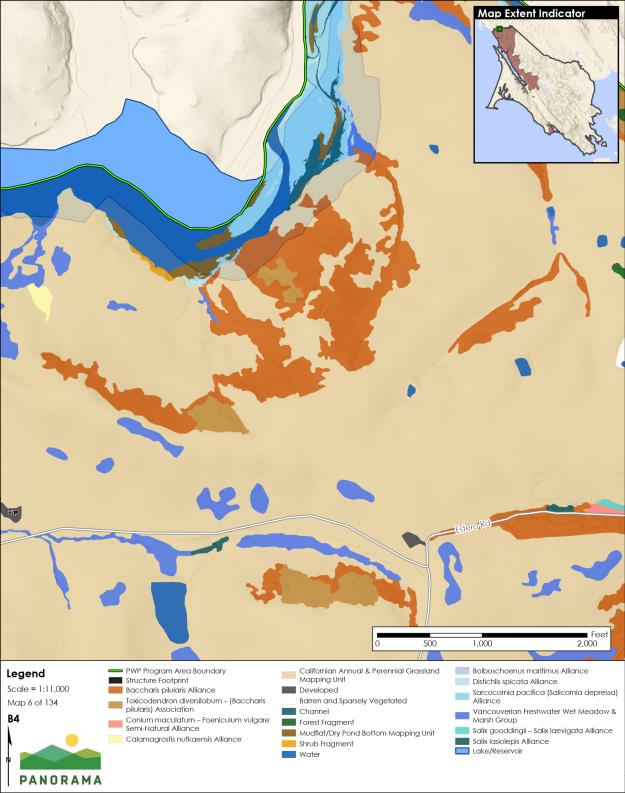


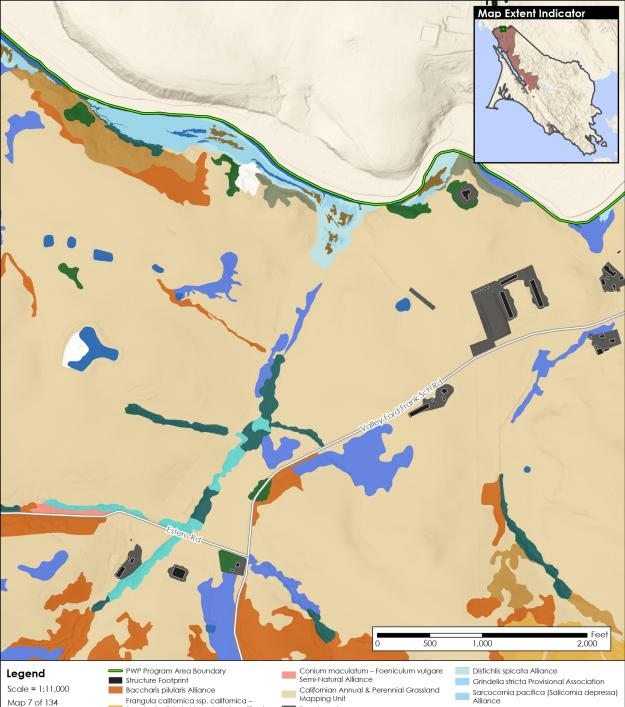
## Water

- Sarcocornia pacifica (Salicornia depressa) Alliance
- Vancouverian Freshwater Wet Meadow &
- Marsh Group Lake/Reservoir
- Pacific Ocean















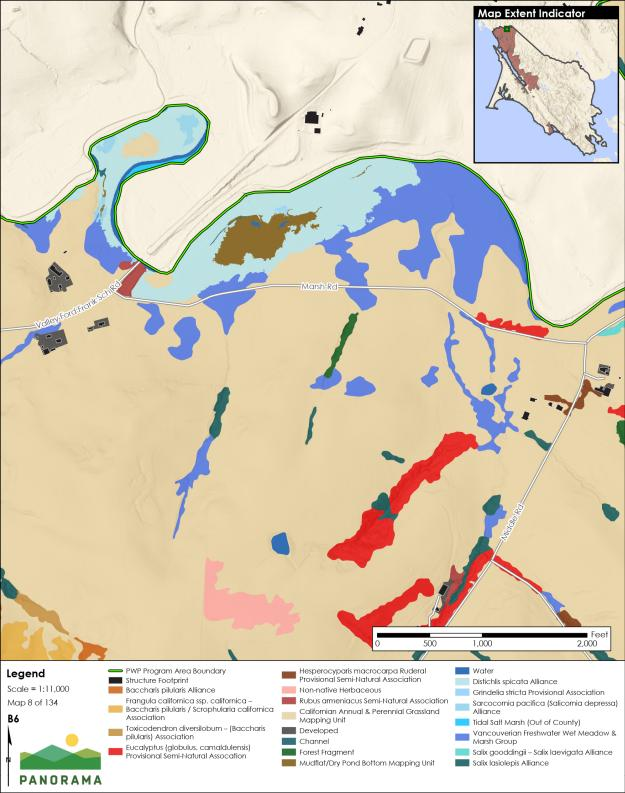
Umbellularia californica Alliance

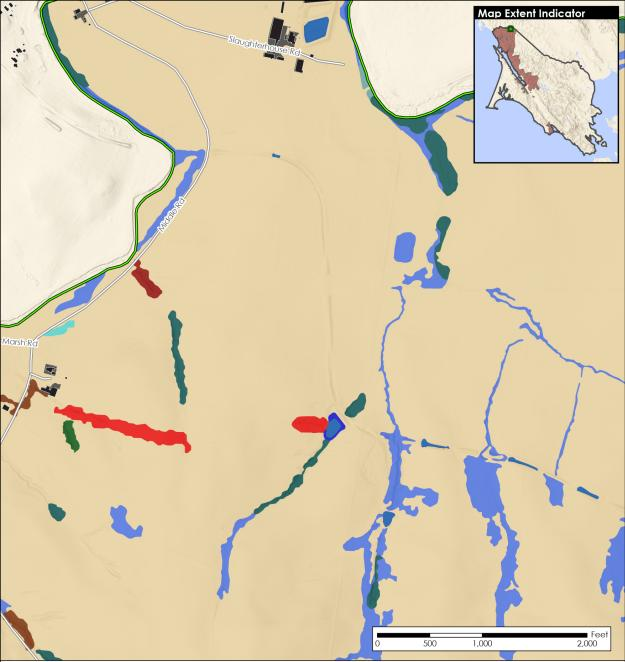
- Barren and Sparsely Vegetated Channel
- Forest Fragment

Developed

- Mudflat/Dry Pond Bottom Mapping Unit
- **Water**

- Spartina foliosa Association
- Vancouverian Freshwater Wet Meadow & Marsh Group
- Salix gooddingii Salix laevigata Alliance
- Salix lasiolepis Alliance









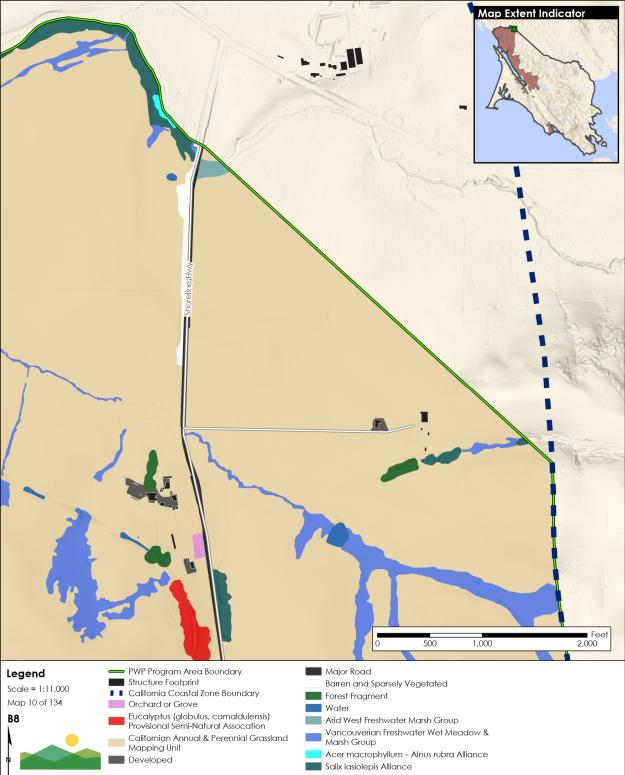


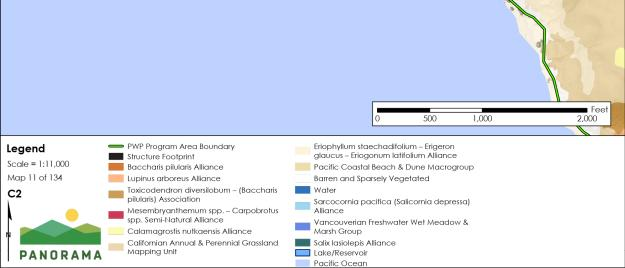
PWP Program Area Boundary
 Structure Footprint
 Eucalyptus (globulus, camaldulensis)
 Provisional Semi-Natural Association
 Hesperocyparis macrocarpa Ruderal
 Provisional Semi-Natural Association
 Pinus radiata Plantation Provisional Semi-Natural Association
 Californian Annual & Perennial Grassland
 Mapping Unit

## Developed

Forest Fragment

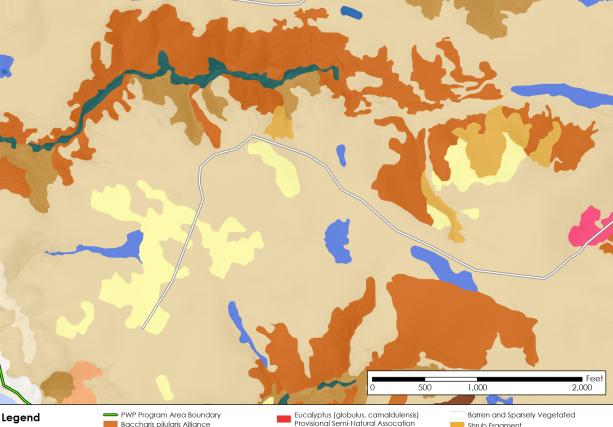
- Water
  - Arid West Freshwater Marsh Group
  - Vancouverian Freshwater Wet Meadow & Marsh Group
  - Western North American Freshwater Aquatic Vegetation Macrogroup
- Salix gooddingii Salix Iaevigata Alliance
- Salix Iasiolepis Alliance





Bodega Bay

**Map Extent Indicator** 

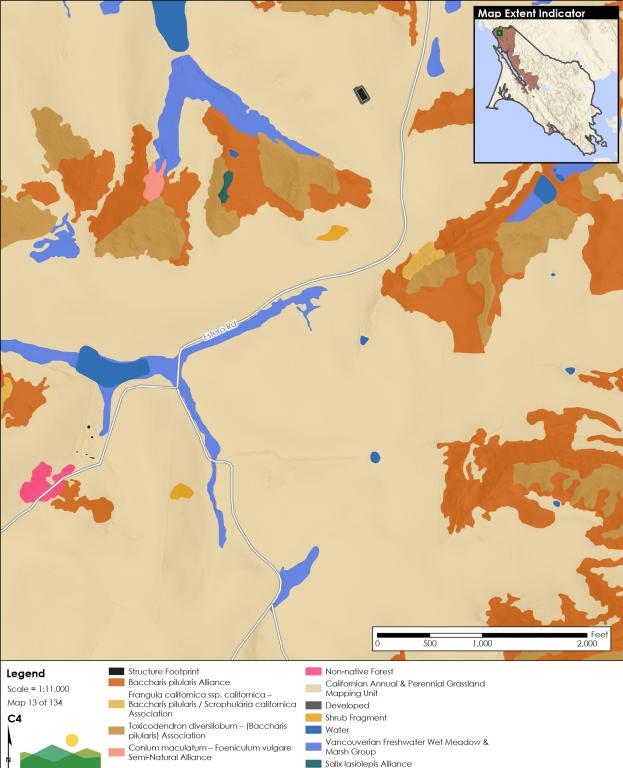


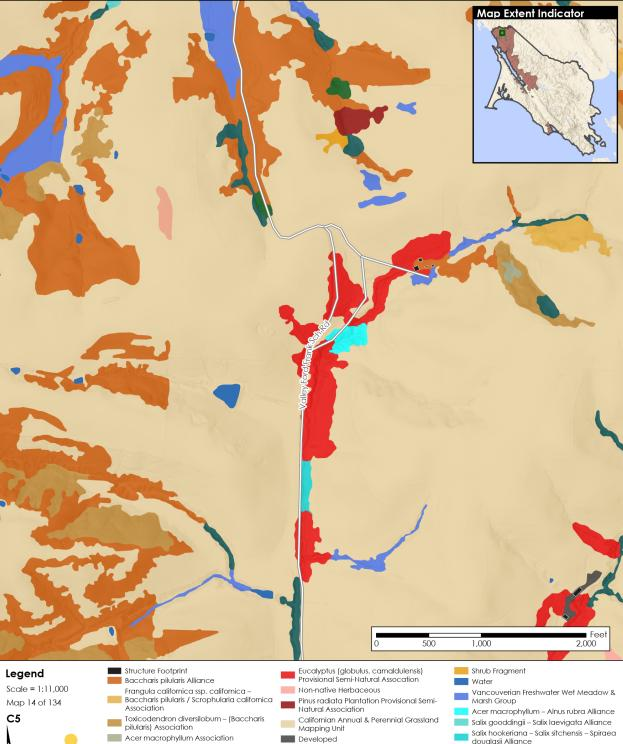
- Scale = 1:11,000 Map 12 of 134
- C3



- Baccharis pilularis Alliance Corylus cornuta / Polystichum munitum
- Association Frangula californica ssp. californica -
- Baccharis pilularis / Scrophularia californica Association
- Lupinus arboreus Alliance
- Toxicodendron diversilobum (Baccharis pilularis) Association
- Hesperocyparis macrocarpa Ruderal Provisional Semi-Natural Association Non-native Forest Calamagrostis nutkaensis Alliance
- Californian Annual & Perennial Grassland Mapping Unit
  - Eriophyllum staechadifolium Erigeron glaucus – Eriogonum latifolium Alliance
- Shrub Fragment Water Vancouverian Freshwater Wet Meadow & Marsh Group Salix lasiolepis Alliance Lake/Reservoir Pacific Ocean

Map Extent Indicator

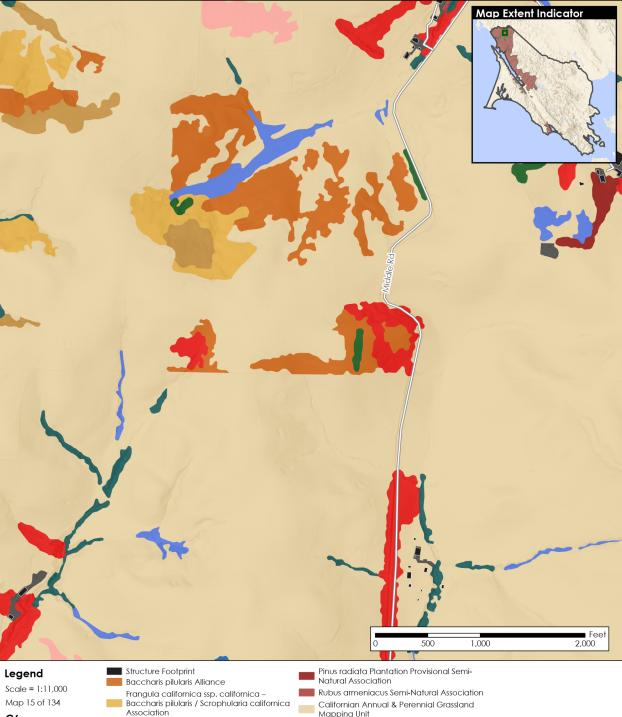




Carthamus Ianatus Invasive Mapping Unit

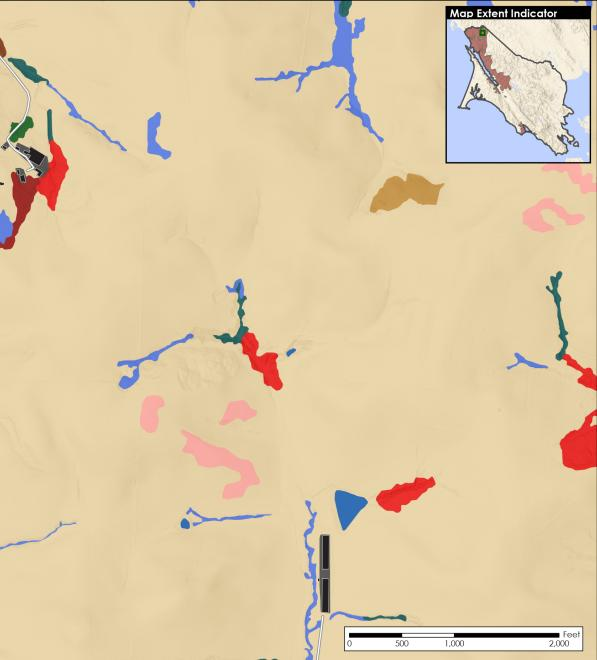
Forest Fragment

- douglasii Alliance
- Salix lasiolepis Alliance















Structure Footprint Toxicodendron diversilobum – (Baccharis pilularis) Association Eucalyptus (globulus, camaldulensis) Provisional Semi-Natural Association Hesperocyparis macrocarpa Ruderal Provisional Semi-Natural Association Non-native Herbaceous Pinus radiata Plantation Provisional Semi-

Natural Association



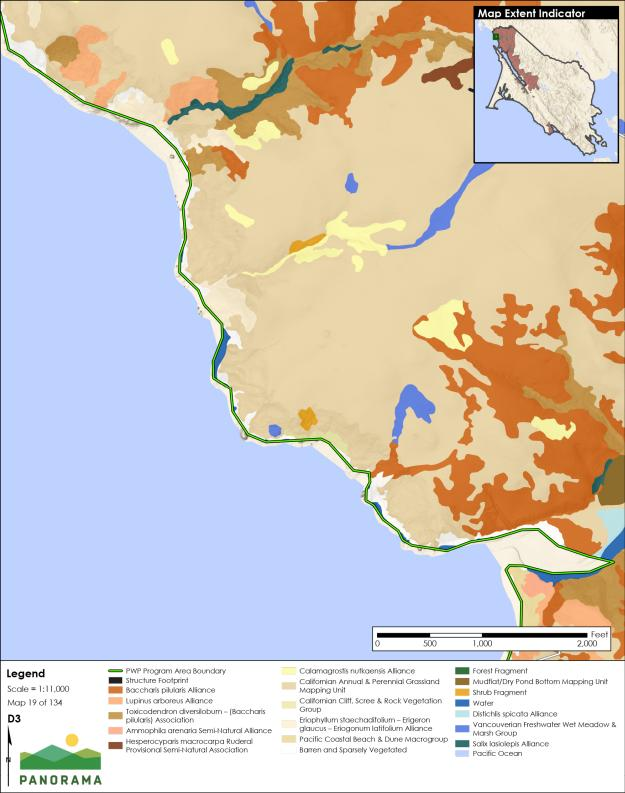


Vancouverian Freshwater Wet Meadow & Marsh Group












Feet

2,000



PANORAMA

PWP Program Area Boundary Structure Footprint Baccharis pilularis Alliance Lupinus arboreus Alliance Toxicodendron diversilobum – (Baccharis pilularis) Association Pinus radiata Plantation Provisional Semi-Natural Association Calamagrostis nutkaensis Alliance Californian Annual & Perennial Grassland Mapping Unit Developed

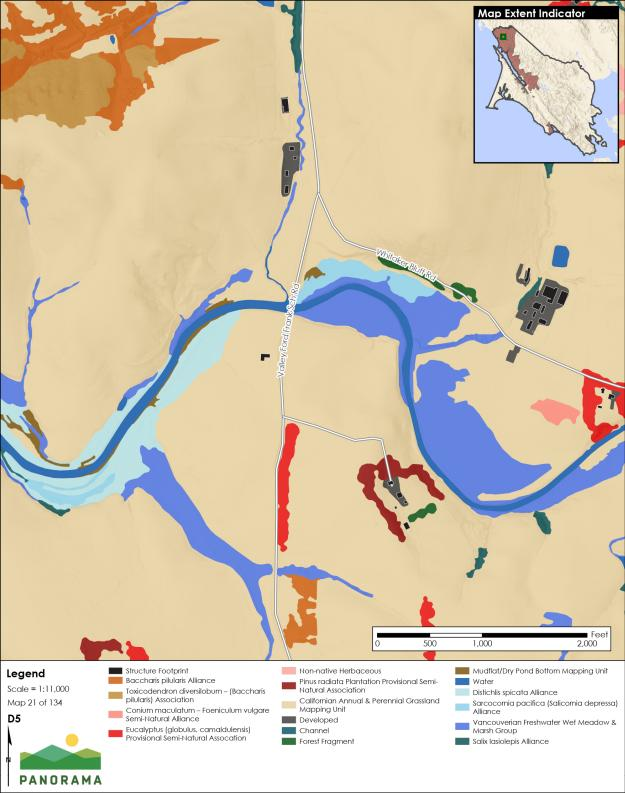
Barren and Sparsely Vegetated

- Channel
- Mudflat/Dry Pond Bottom Mapping Unit

500

1,000

- Shrub Fragment
- Water
- Distichlis spicata Alliance
- Sarcocornia pacifica (Salicornia depressa) Alliance
- Vancouverian Freshwater Wet Meadow & Marsh Group
- 📕 Salix lasiolepis Alliance



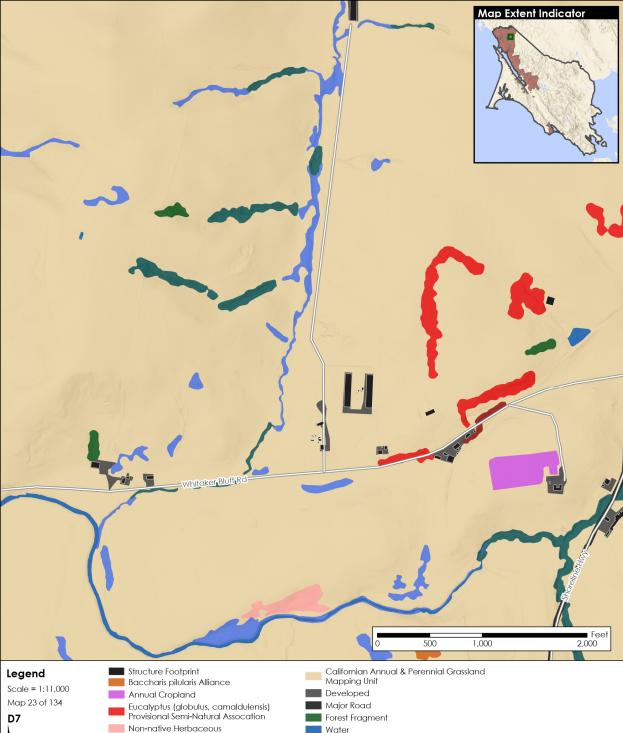


Eucalyptus (globulus, camaldulensis) Provisional Semi-Natural Assocation Hesperocyparis macrocarpa Ruderal Provisional Semi Natural Association

PANORAMA

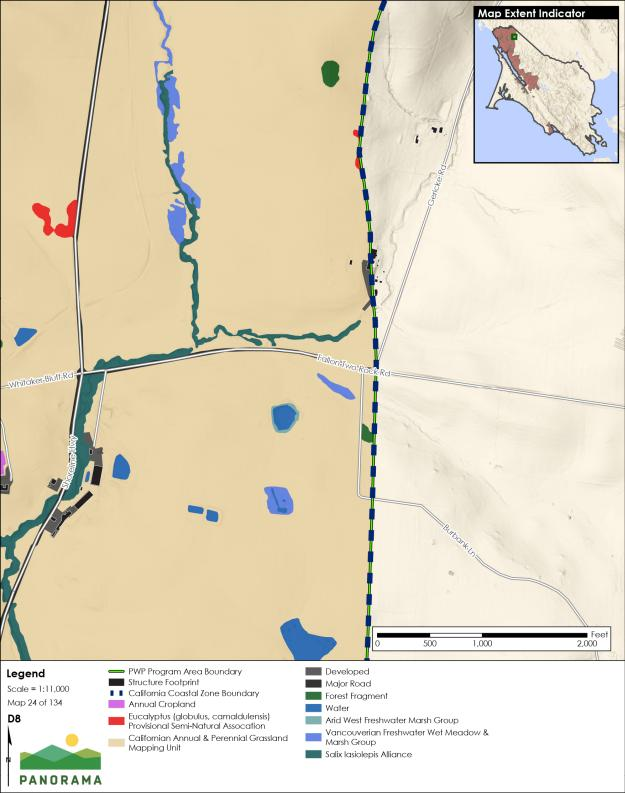
Provisional Semi-Natural Association Non-native Herbaceous Arid West Freshwater Marsh Group Vancouverian Freshwater Wet Meadow &

- Marsh Group
- Salix lasiolepis Alliance




Pinus radiata Plantation Provisional Semi-Natural Association PANORAMA

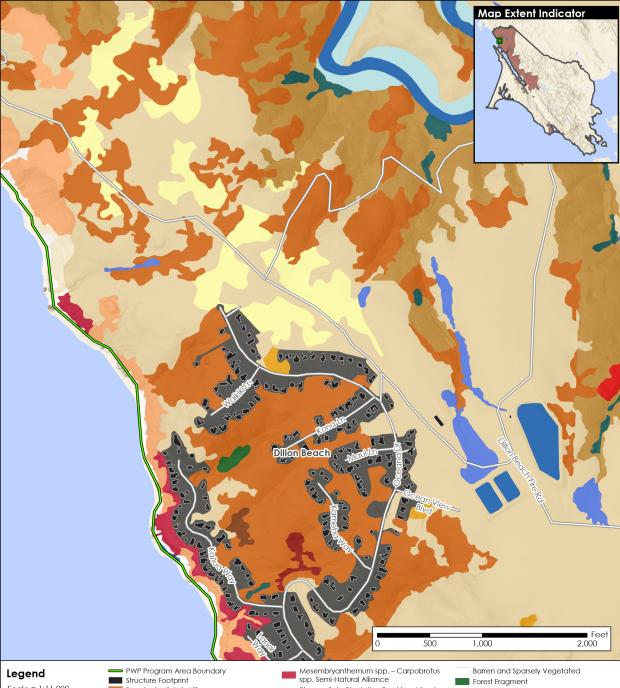
Water Vancouverian Freshwater Wet Meadow & Marsh Group Salix Iasiolepis Alliance







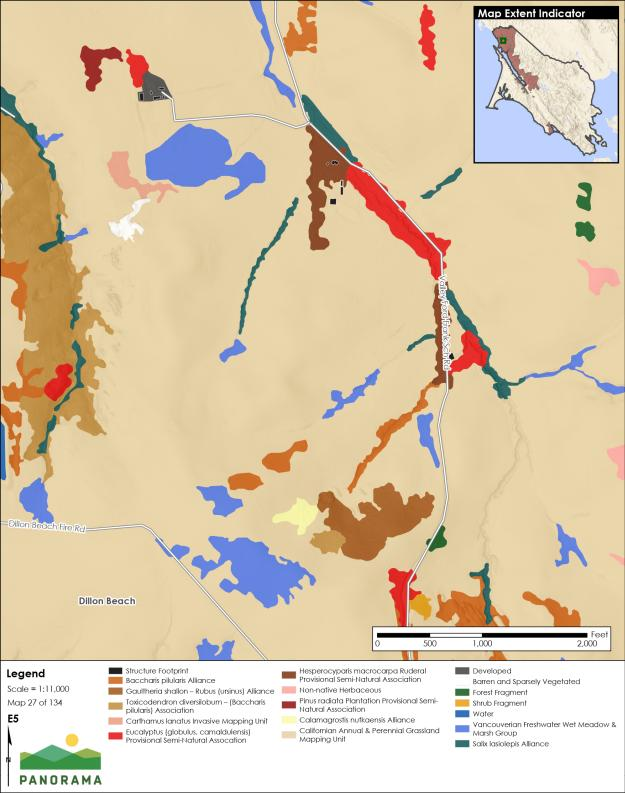
**Dillon Beach** 

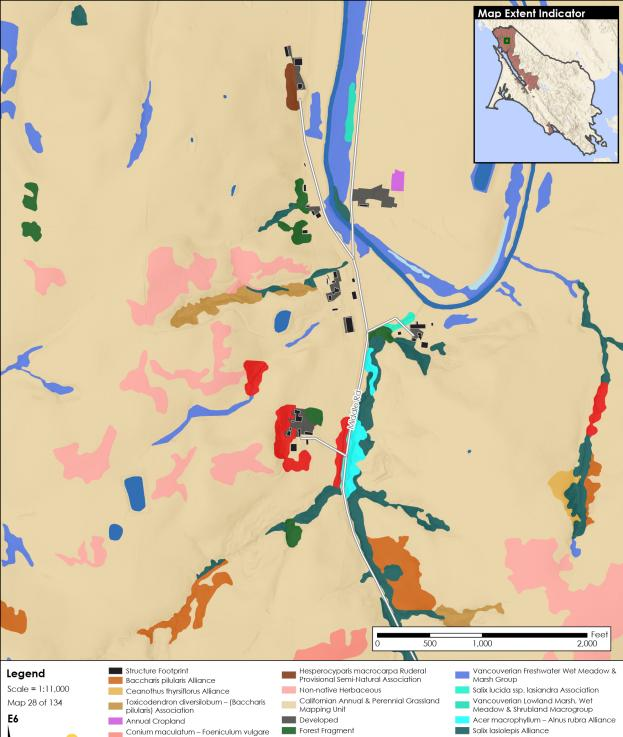


Scale = 1:11,000 Map 26 of 134

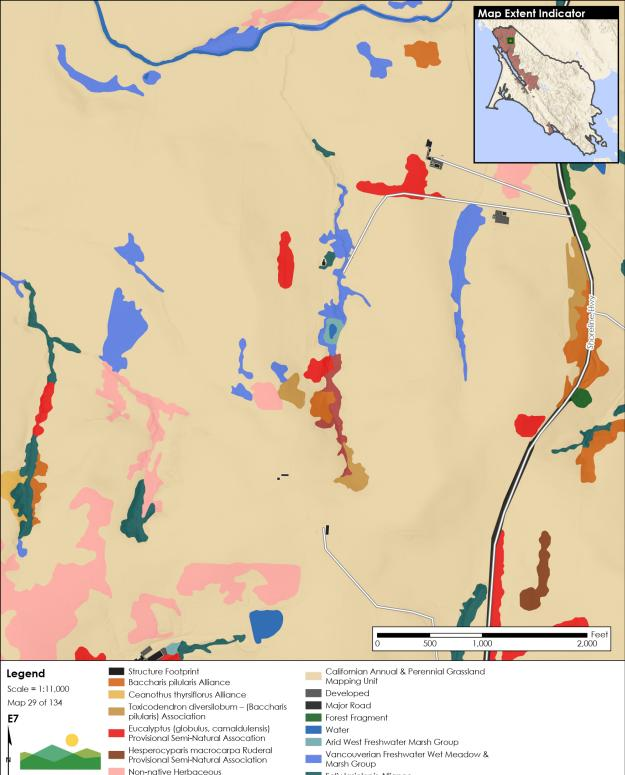






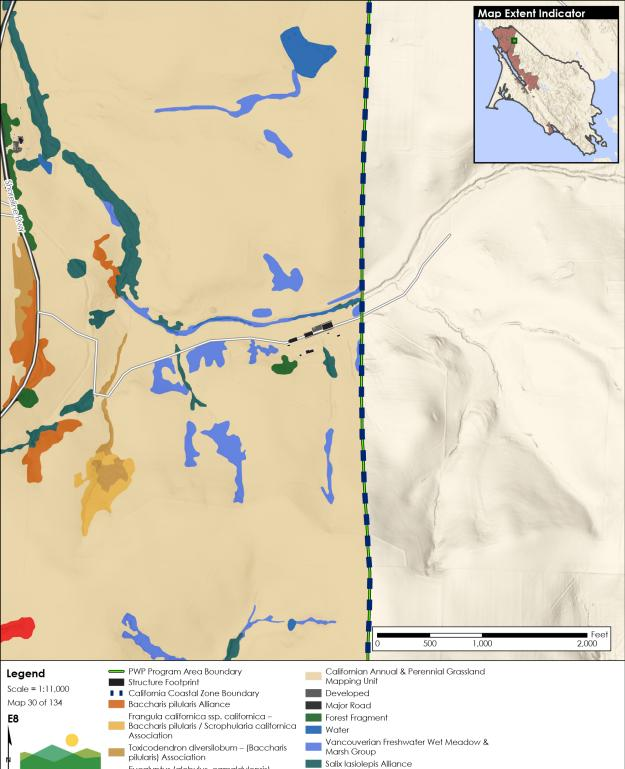




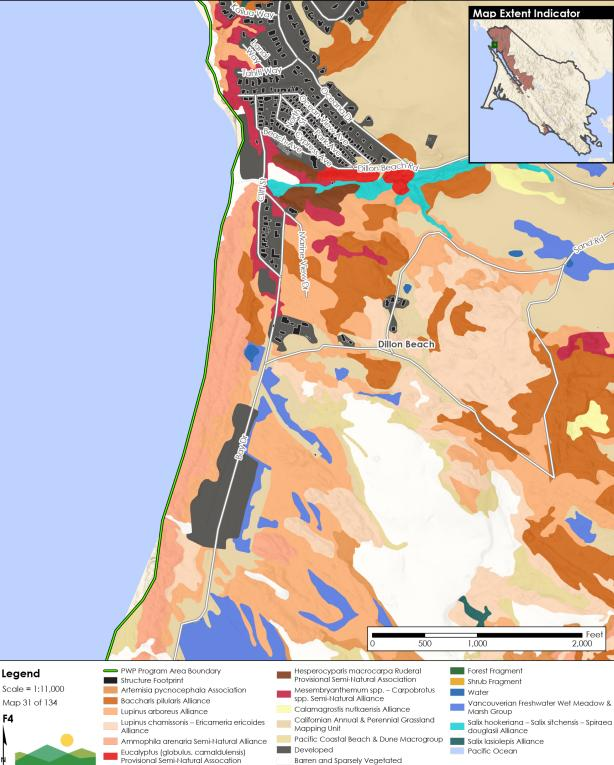


PANORAMA Rubus armenia

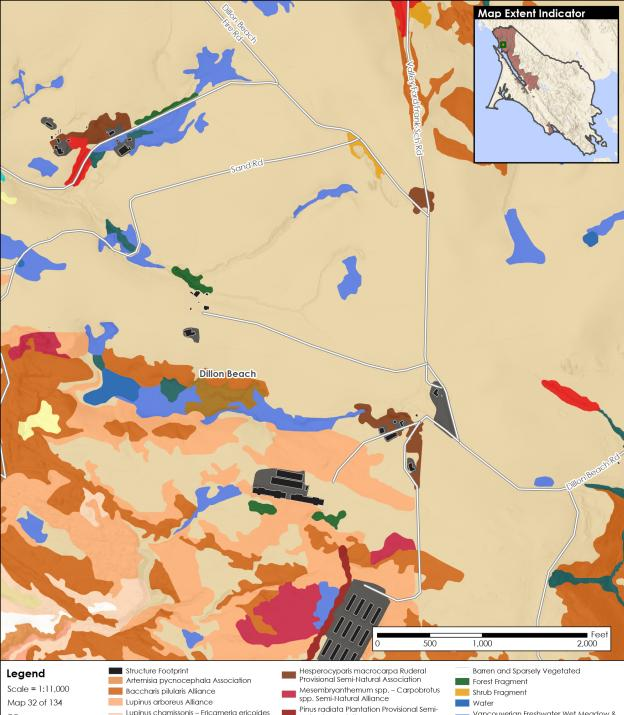
Non-native Herbaceous Salix Iasiolepis Alliance Rubus armeniacus Semi-Natural Association



Eucalyptus (globulus, camaldulensis) Provisional Semi-Natural Assocation



F4

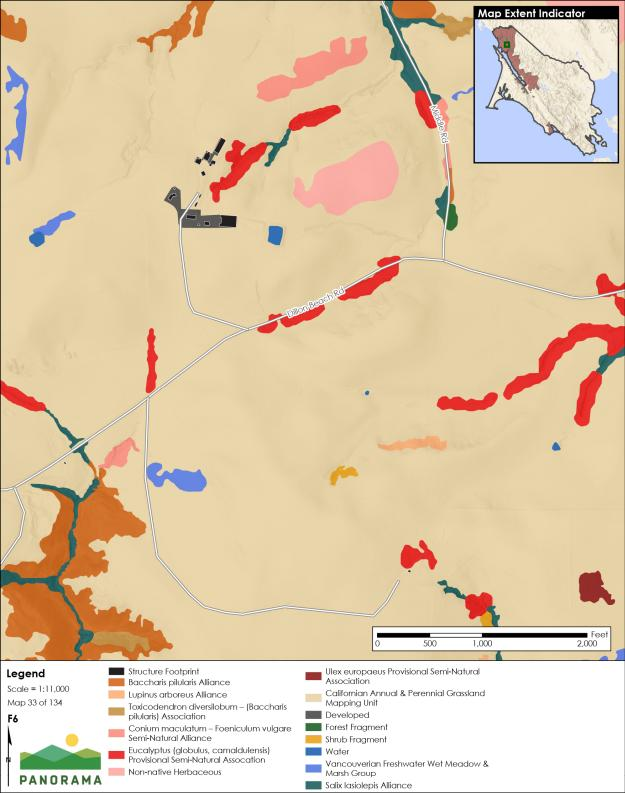


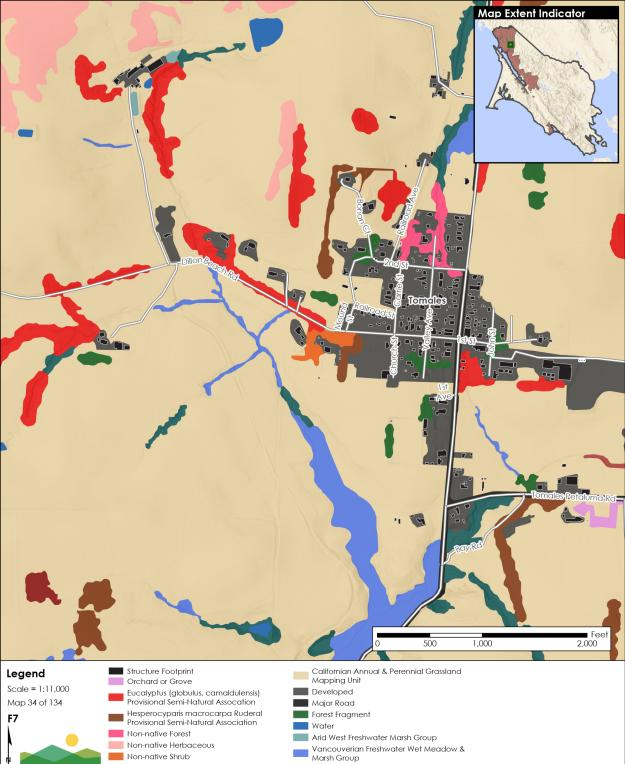




 Mesembryanthemum spp. – Carpobrotus spp. Semi-Natural Alliance
 Pinus radiata Plantation Provisional Semi-Natural Association
 Calamagrostis nutkaensis Alliance
 Californian Annual & Perennial Grassland Mapping Unit
 Pacific Coastal Beach & Dune Macrogroup
 Developed



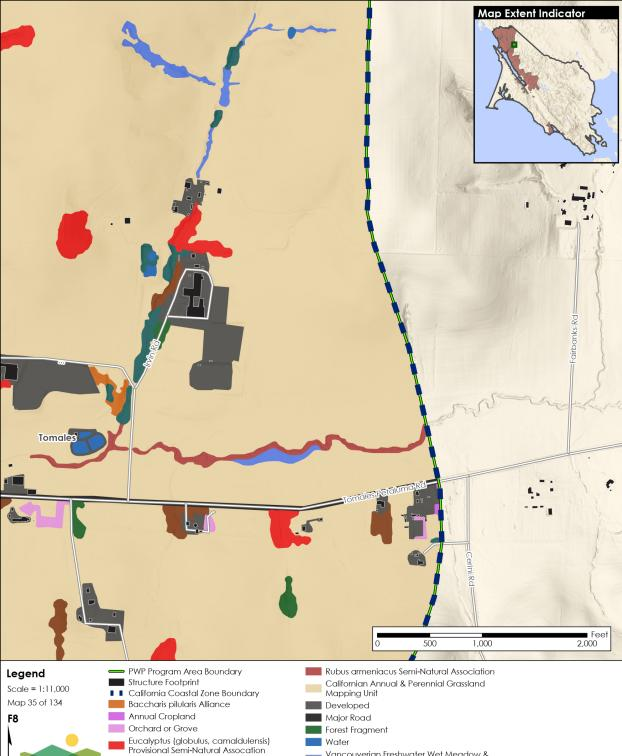




 Non-native Shrub
 Marsh Group

 Rubus armeniacus Semi-Natural Association
 Salix lasiolepis Alliance

Ulex europaeus Provisional Semi-Natural Association

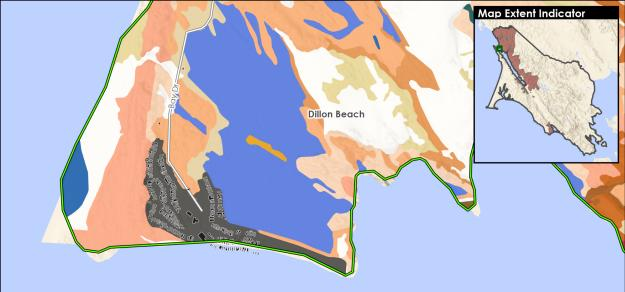


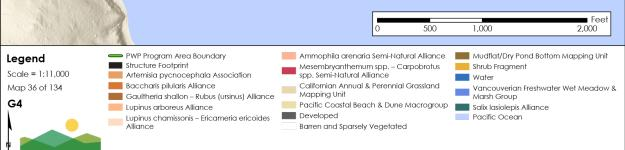
Hesperocyparis macrocarpa Ruderal Provisional Semi-Natural Association

PANORAMA

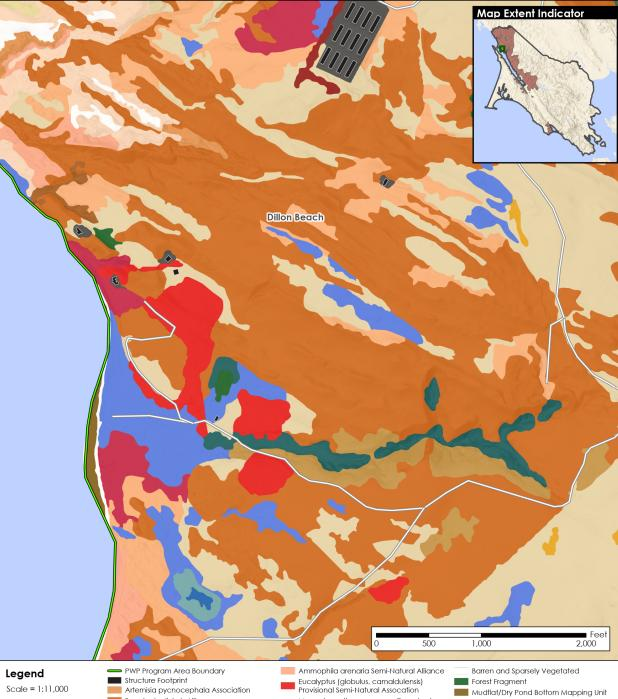
Water Vancouverian Freshwater Wet Meadow & Marsh Group

Salix Iasiolepis Alliance





PANORAMA









Mesembryanthemum spp. – Carpobrotus spp. Semi-Natural Alliance

Pinus radiata Plantation Provisional Semi-Natural Association

Californian Annual & Perennial Grassland Mapping Unit

Pacific Coastal Beach & Dune Macrogroup Developed

Shrub Fragment

Water

Arid West Freshwater Marsh Group Vancouverian Freshwater Wet Meadow & Marsh Group

Salix lasiolepis Alliance

Pacific Ocean



Dillon Beach



Map 38 of <sup>\*</sup> **G6** 



- Structure Footprint Artemisia californica – (Salvia leucophylla) Alliance
  - Baccharis pilularis Alliance Corylus cornuta / Polystichum munitum
  - Association
  - Toxicodendron diversilobum (Baccharis pilularis) Association
- Eucalyptus (globulus, camaldulensis) Provisional Semi-Natural Assocation Non-native Forest Ulex europaeus Provisional Semi-Natural
  - Association
  - Californian Annual & Perennial Grassland Mapping Unit
- Developed
- Major Road

Mudflat/Dry Pond Bottom Mapping Unit Shrub Fragment

Feet

2,000

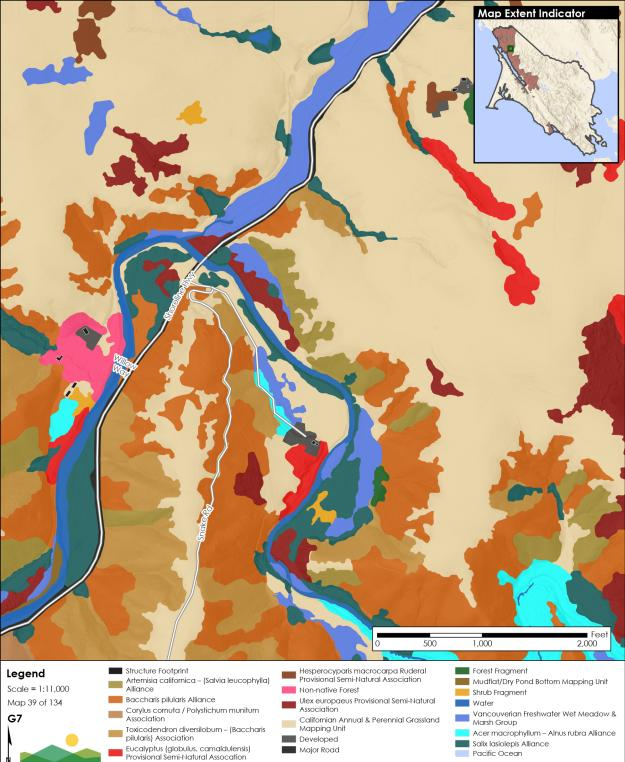
Shrub Fragmer

1,000

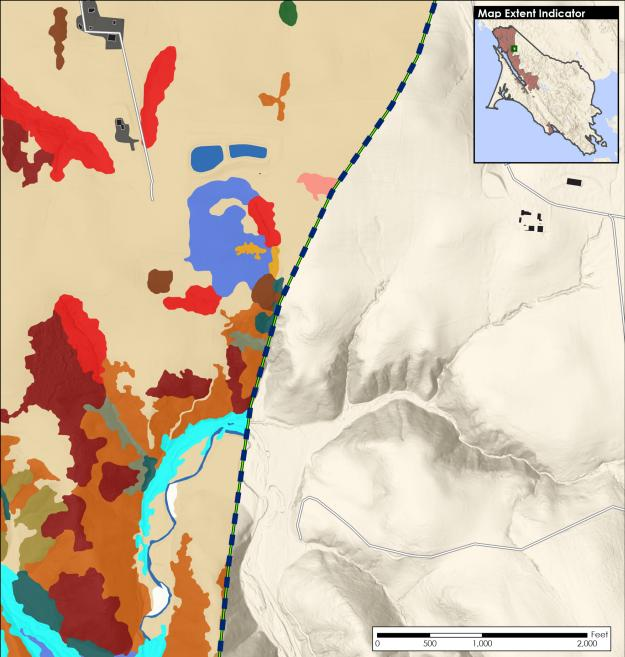
Water

500

- Vancouverian Freshwater Wet Meadow & Marsh Group
- Acer macrophyllum Alnus rubra Alliance
- Salix lasiolepis Alliance
- Pacific Ocean



PANORAMA





Scale = 1:11,000 Map 40 of 134

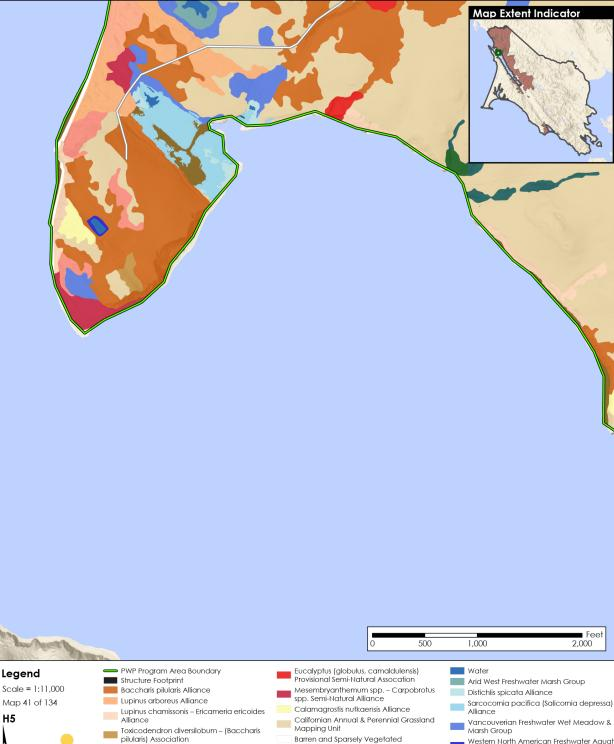




PWP Program Area Boundary Structure Footprint California Coastal Zone Boundary Artemisia californica – (Salvia leucophylla) Alliance Baccharis pilularis Alliance Toxicodendron diversilobum – (Baccharis pilularis) Association

Umbellularia californica Alliance

- Conium maculatum Foeniculum vulgare Semi-Natural Alliance Eucalyptus (globulus, camaldulensis) Provisional Semi-Natural Assocation
- Hesperocyparis macrocarpa Ruderal Provisional Semi-Natural Association
- Ulex europaeus Provisional Semi-Natural Association
- Californian Annual & Perennial Grassland Mapping Unit
- Developed
  - Barren and Sparsely Vegetated
  - Forest Fragment
  - Shrub Fragment
- Water
- Vancouverian Freshwater Wet Meadow & Marsh Group
  - Acer macrophyllum Alnus rubra Alliance
- Salix lasiolepis Alliance



Ammophila arenaria Semi-Natural Alliance Conium maculatum – Foeniculum vulgare Semi-Natural Alliance

PANORAMA

Californian Annual & Perennial Grassland Mapping Unit Barren and Sparsely Vegetated Channel Forest Fragment Mudflat/Dry Pond Bottom Mapping Unit

					t Indicator
		k	0 500	1,000	Feet 2,000
egend	PWP Program Area Boundary     Structure Ecotorint	Eucalyptus (globu Provisional Semi-N	Ilus, camaldulensis) Iatural Assocation	Mudflat/Dry Pond	Bottom Mapping Unit



Map 42 of 134





Corylus cornuta / Polystichum munitum Association

Lupinus chamissonis – Ericameria ericoides Alliance

Toxicodendron diversilobum – (Baccharis pilularis) Association

Eucalyptus (globulus, camaldulensis) Provisional Semi-Natural Assocation Hesperocyparis macrocarpa Ruderal Provisional Semi-Natural Association Ulex europaeus Provisional Semi-Natural Association Calamagrostis nutkaensis Alliance Californian Annual & Perennial Grassland Mapping Unit Developed Major Road

Channel

Shrub Fragment Water Bolboschoenus maritimus Alliance Distichiis spicata Alliance Sarcocornia pacifica (Salicornia depressa) Alliance Spartina foliosa Association Vancouverian Freshwater Wet Meadow & Marsh Group Salix lasiolepis Alliance Pacific Ocean





Scale = 1:11,000 Map 43 of 134







Eucalyptus (globulus, camaldulensis) Provisional Semi-Natural Assocation Ulex europaeus Provisional Semi-Natural

Association Californian Annual & Perennial Grassland

Mapping Unit Developed

- 📕 Major Road Forest Fragment

Mudflat/Dry Pond Bottom Mapping Unit Water

Feet

2,000

Vancouverian Freshwater Wet Meadow & Marsh Group

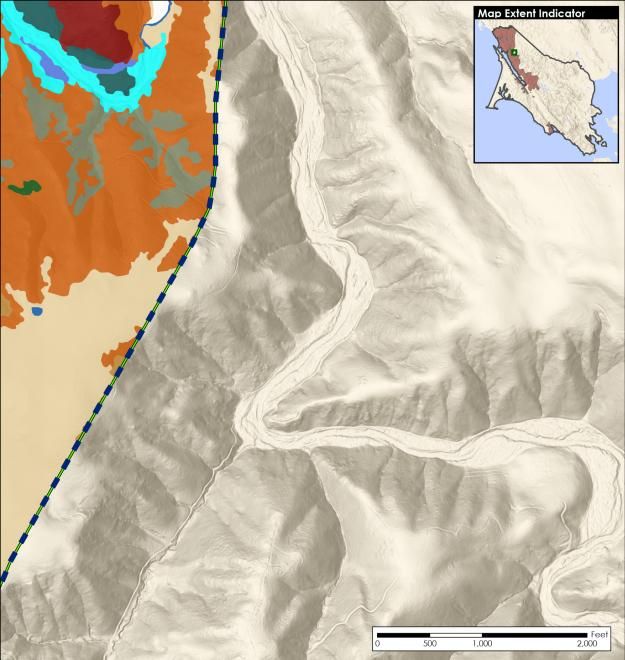
Acer macrophyllum – Alnus rubra Alliance

Salix lasiolepis Alliance

Pacific Ocean

1,000

500







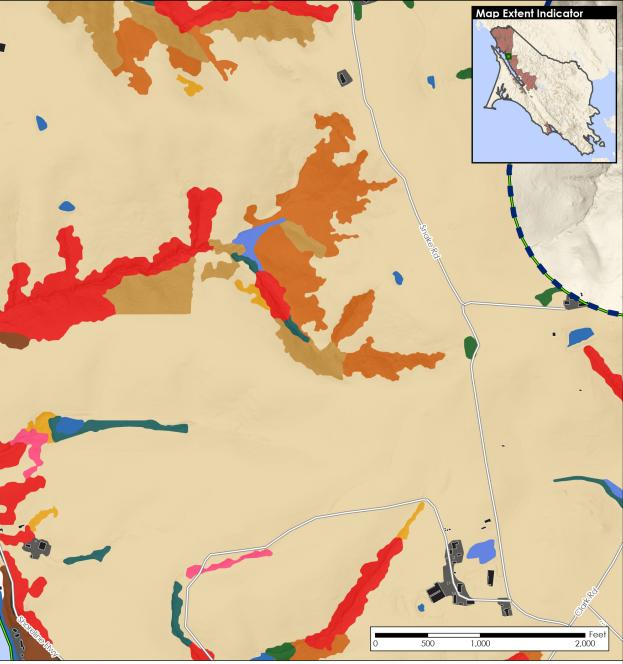
Barren and Sparsely Vegetated



- Vancouverian Freshwater Wet Meadow & Marsh Group
- Acer macrophyllum Alnus rubra Alliance
- Salix lasiolepis Alliance








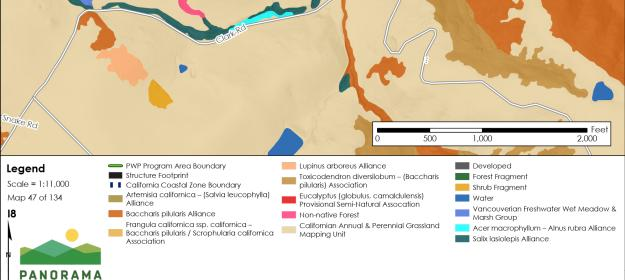
Legend Scale = 1:11,000 Map 46 of 134

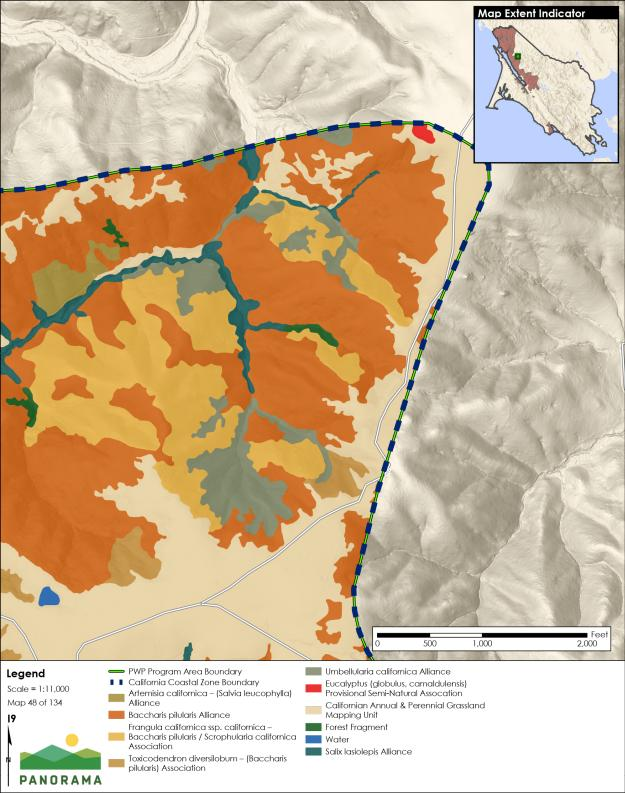


PWP Program Area Boundary Structure Footprint California Coastal Zone Boundary Baccharis pilularis Alliance Toxicodendron diversilobum – (Baccharis pilularis) Association Eucalyptus (globulus, camaldulensis) Provisional Semi-Natural Association Hesperocyparis macrocarpa Ruderal Provisional Semi-Natural Association Non-native Forest











1,000

2,000







**Map Extent Indicator** 

PWP Program Area Boundary
 Structure Footprint
 Eucalyptus (globulus, camaldulensis)
 Provisional Semi-Natural Association
 Hesperocyparis macrocarpa Ruderal
 Provisional Semi-Natural Association
 Californian Annual & Perennial Grassland
 Mapping Unit

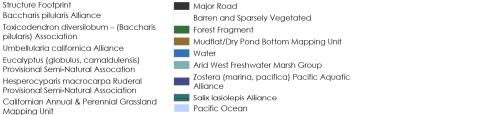
- Developed
- Major Road
  - Barren and Sparsely Vegetated

0

- Mudflat/Dry Pond Bottom Mapping Unit
- Water
  - Zostera (marina, pacifica) Pacific Aquatic
- Alliance Racific Occar
- Pacific Ocean









Feet

2,000



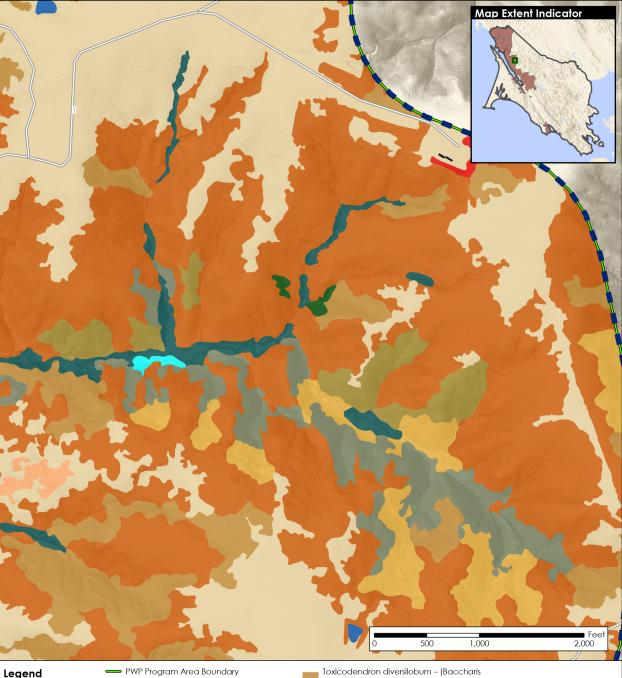
Map 51 of 134

Snake Rd



 Structure Footprint
 Artemisia californica – (Salvia leucophylla) Alliance
 Baccharis pilularis Alliance
 Lupinus arboreus Alliance
 Toxicodendron diversilobum – (Baccharis pilularis) Association
 Umbellularia californica Alliance
 Eucalyptus (globulus, camaldulensis) Provisional Semi-Natural Association



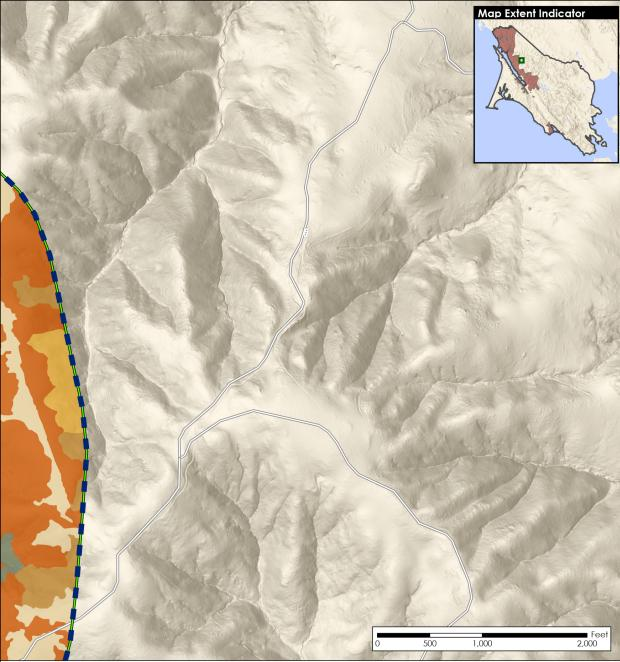












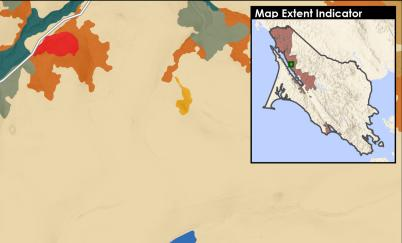


PANORAMA

 PWP Program Area Boundary
 California Coastal Zone Boundary
 Baccharis pilularis Alliance
 Frangula californica ssp. californica –
 Baccharis pilularis / Scrophularia californica Association
 Toxicodendron diversilobum – (Baccharis pilularis) Association
 Umbellularia californica Alliance
 Californian Annual & Perennial Grassland Mapping Unit



## Map Extent Indicator






Map 55 of 134







Relationaria

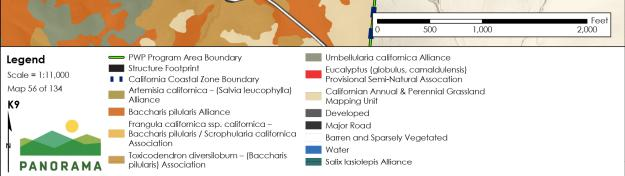


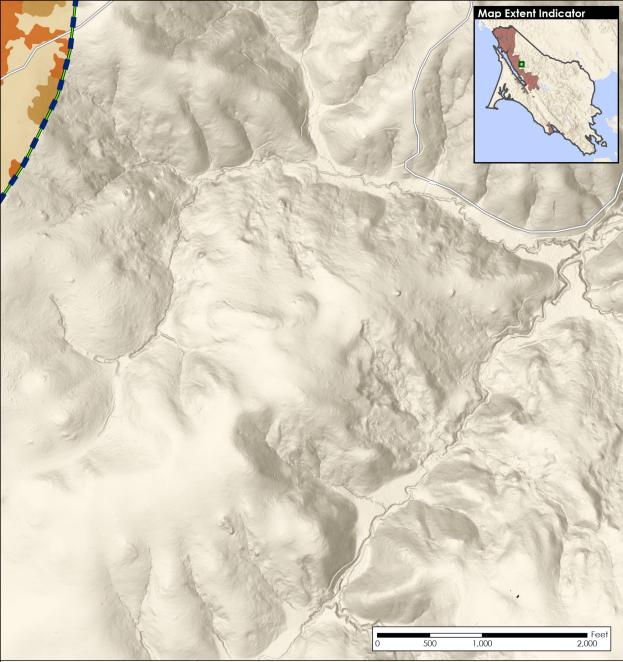
500

Feet

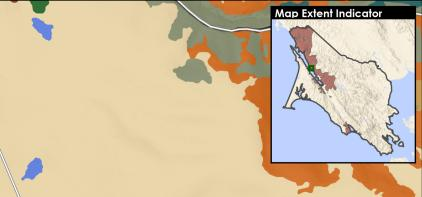


MarshellPetelumerRel











Map 58 of 134

L8





Son Brand Stars

Baccharis pilularis Alliance

Toxicodendron diversilobum – (Baccharis pilularis) Association

Umbellularia californica Alliance

- Mapping Unit Developed 📕 Major Road
- Barren and Sparsely Vegetated

Natural Association

- 111 Forest Fragment
- Mudflat/Dry Pond Bottom Mapping Unit

Feet

2,000

Water

1,000

V

500

0

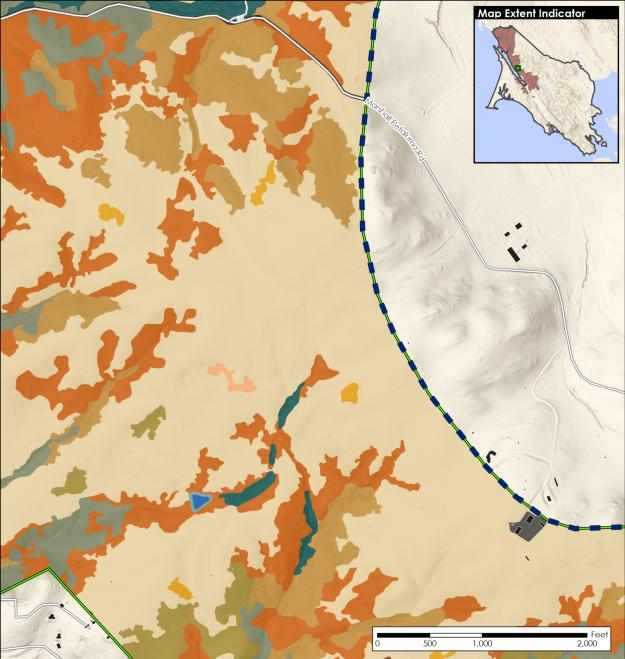
Hesperocyparis macrocarpa Ruderal

Pinus radiata Plantation Provisional Semi-

Californian Annual & Perennial Grassland

Provisional Semi-Natural Association

- Spartina foliosa Association
- Vancouverian Freshwater Wet Meadow & Marsh Group
- Salix lasiolepis Alliance
- Pacific Ocean

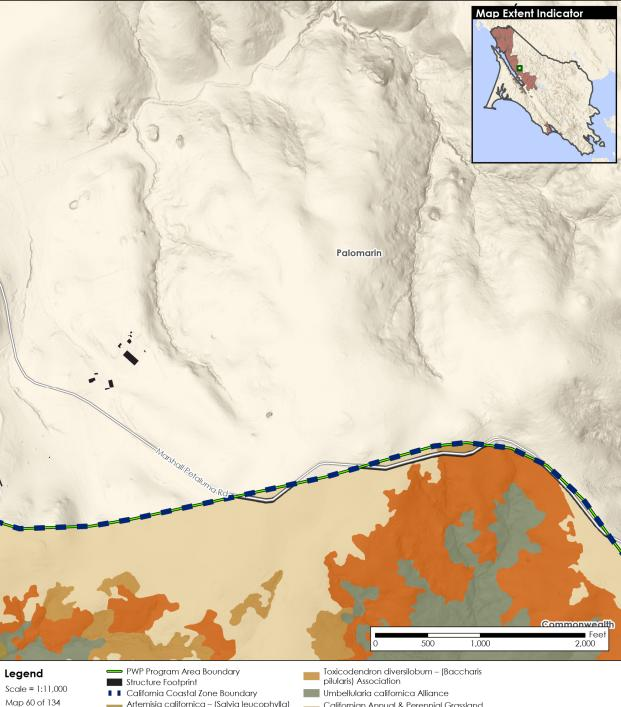






Arid West Freshwater Marsh Group
Salix lasiolepis Alliance

Water

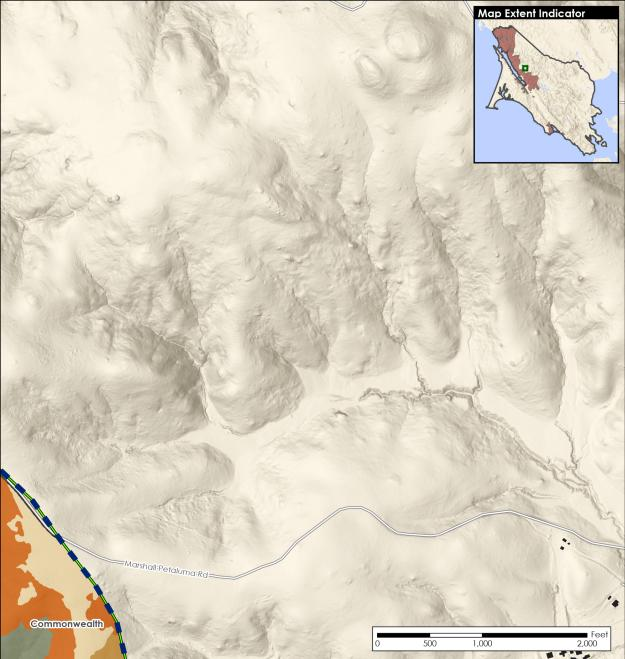


- Artemisia californica (Salvia leucophylla) Alliance
  - Baccharis pilularis Alliance

L10

PANORAMA

- Californian Annual & Perennial Grassland Mapping Unit
- Major Road









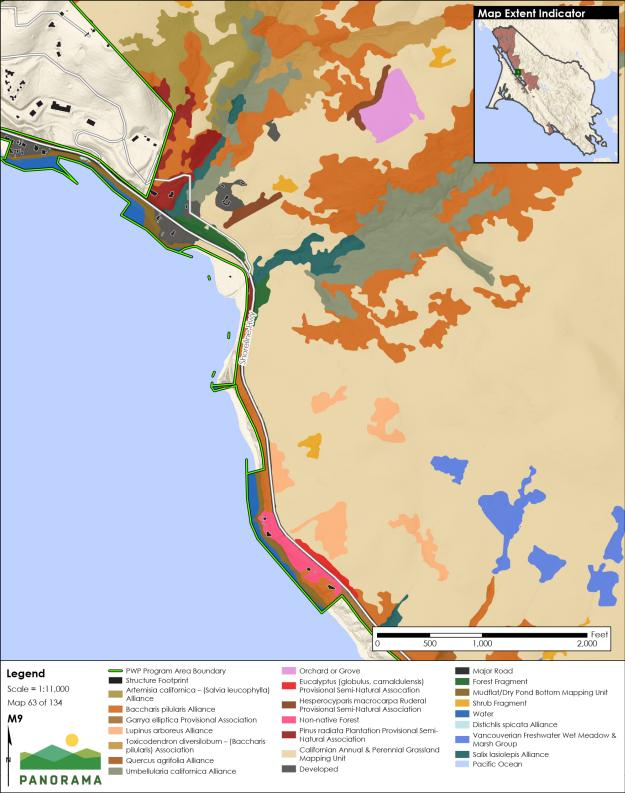
0

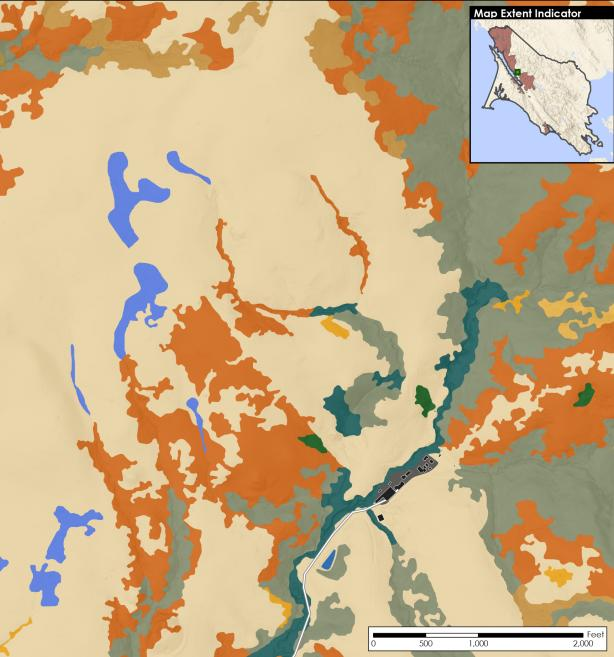
500

epson:1

ſ

Feet







Legend

M10

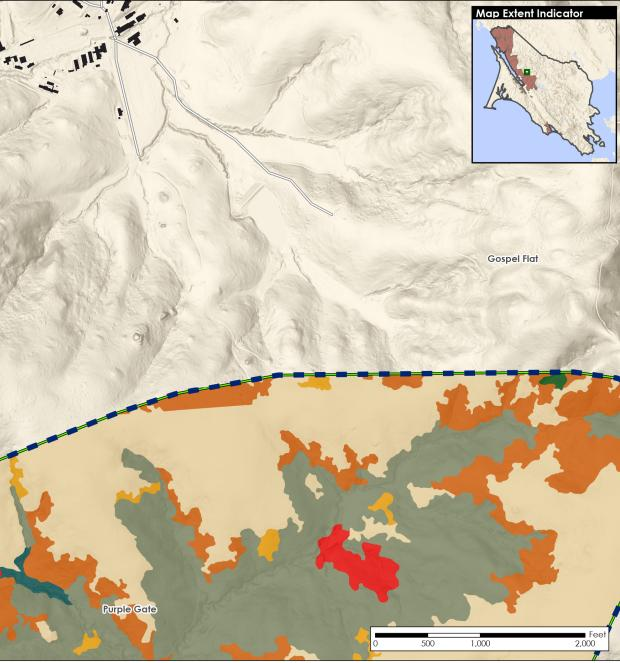
Scale = 1:11,000

Map 64 of 134



Map Extent Indicator

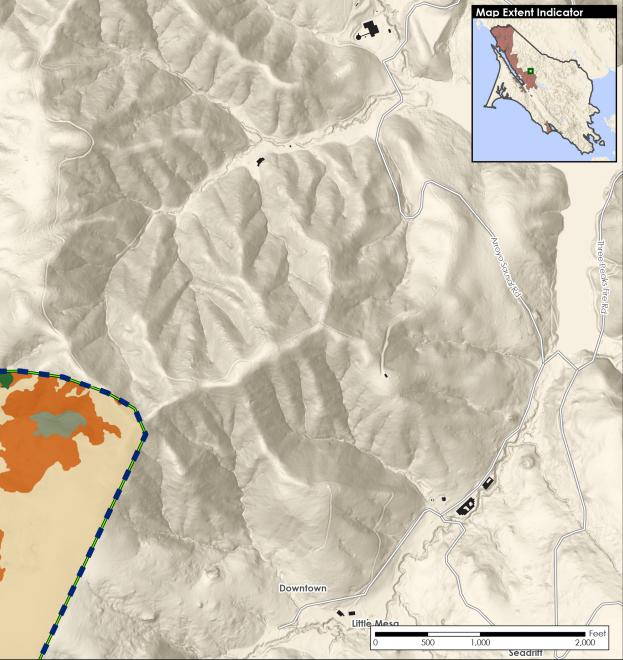




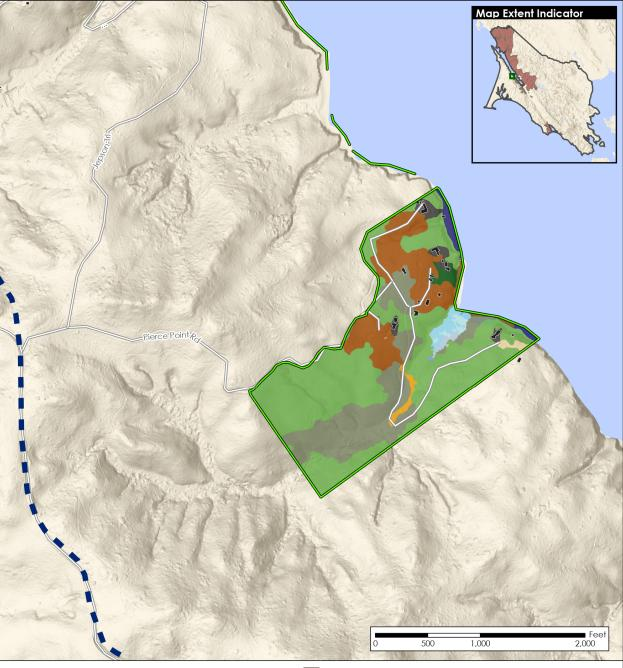


PANORAMA

Californian Annual & Perennial Grassland Mapping Unit Forest Fragment Shrub Fragment Salix Iasiolepis Alliance











N9



**Map Extent Indicator** =Sheep:Ranch:Rd=











PWP Program Area Boundary
 Structure Footprint

- Artemisia californica (Salvia leucophylla) Alliance
- Baccharis pilularis Alliance Frangula californica ssp. californica – Baccharis pilularis / Scrophularia californica Association
- Toxicodendron diversilobum (Baccharis pilularis) Association Umbellularia californica Alliance
  - Eucalyptus (globulus, camaldulensis) Provisional Semi-Natural Assocation Californian Annual & Perennial Grassland Mapping Unit
- Developed
  - Barren and Sparsely Vegetated
- Forest Fragment Shrub Fragment

1,000

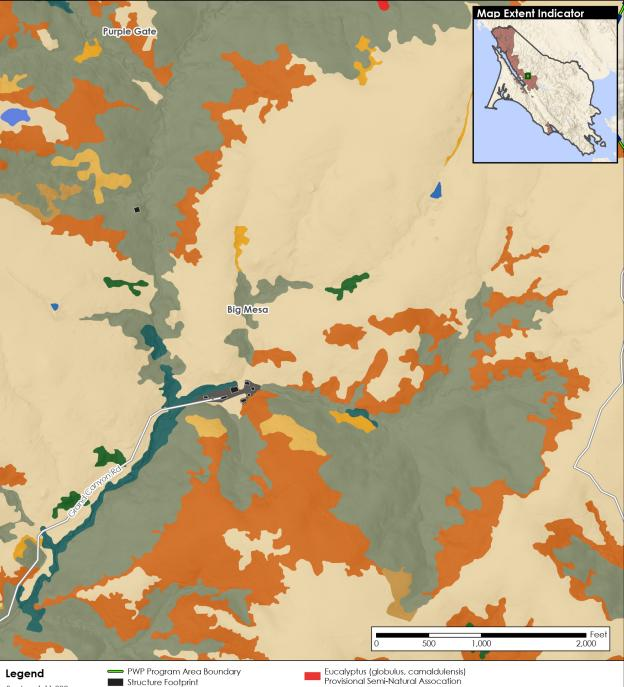
500

- Water
- Arid West Freshwater Marsh Group
- Vancouverian Freshwater Wet Meadow & Marsh Group

Feet

2,000

- Alnus rhombifolia Alliance
- Salix lasiolepis Alliance

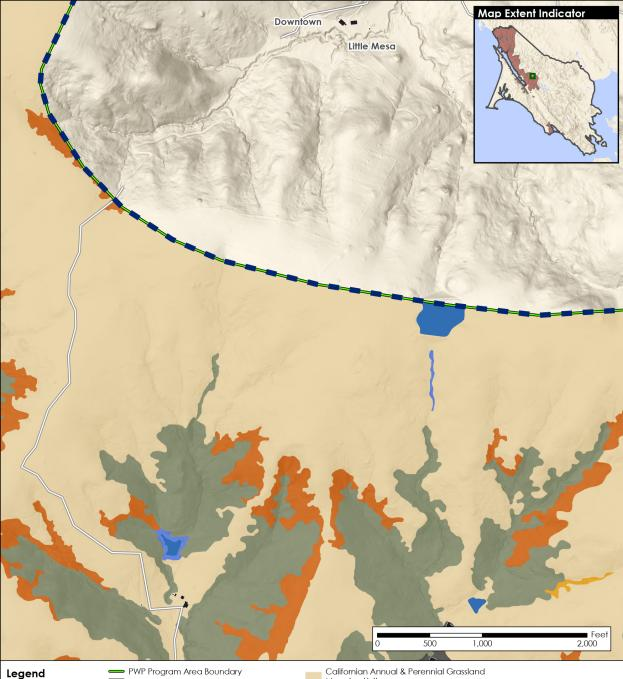












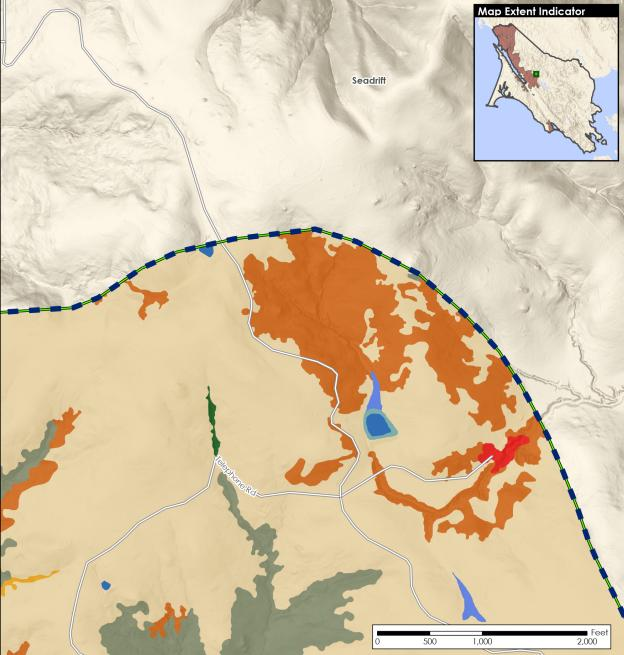






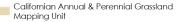






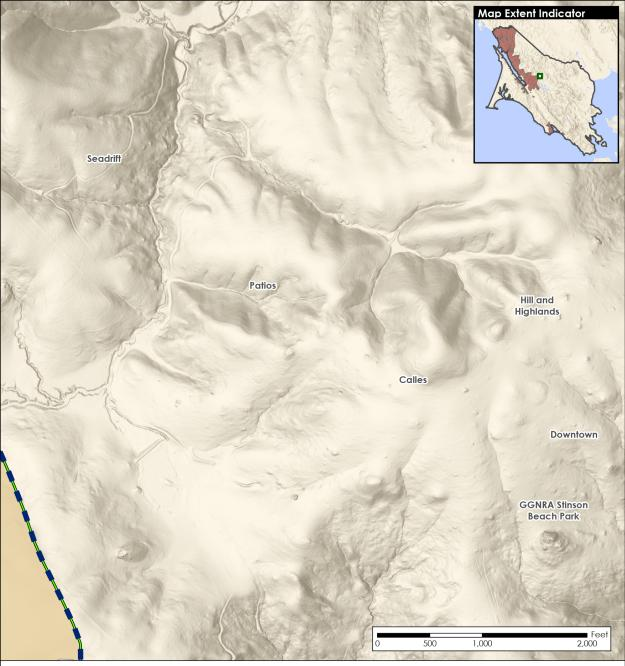








- Shrub Fragment
- Water
- Arid West Freshwater Marsh Group
- Vancouverian Freshwater Wet Meadow & Marsh Group



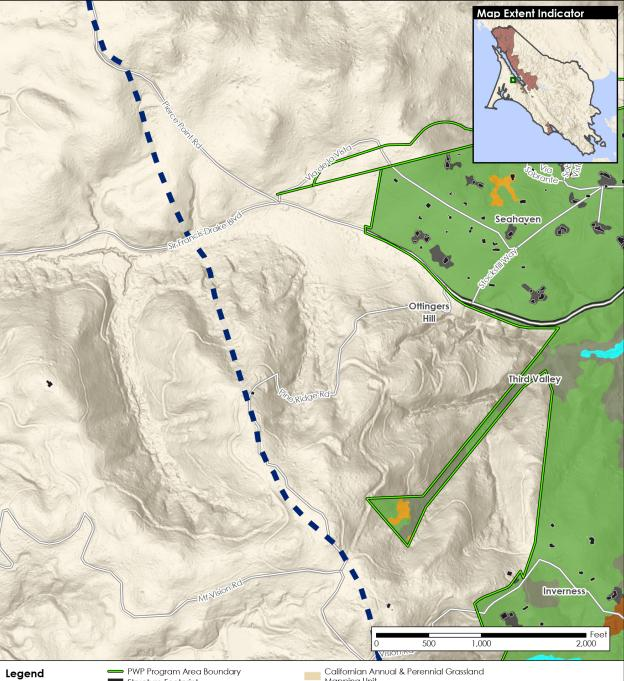
Legend Scale = 1:11,000 Map 75 of 134





PWP Program Area Boundary
 California Coastal Zone Boundary

California Coastal Zone Boundary Californian Annual & Perennial Grassland Mapping Unit

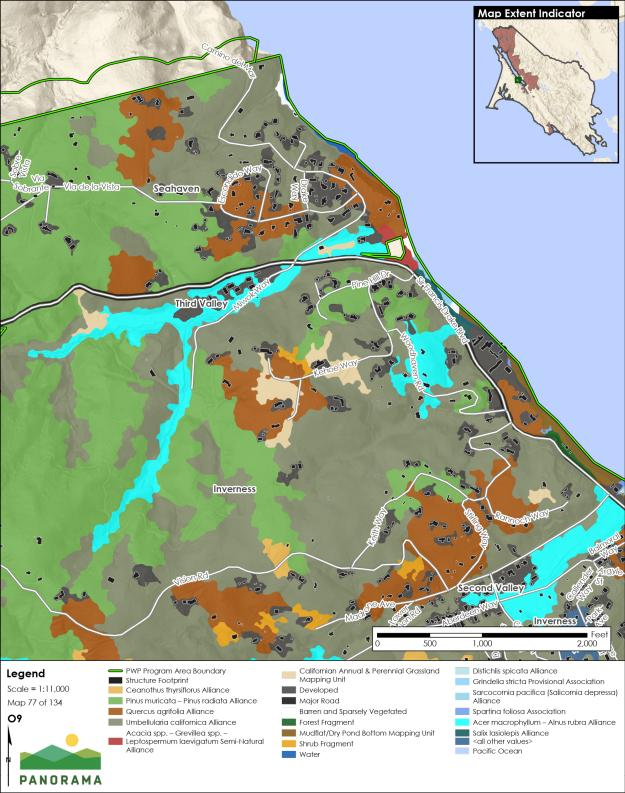




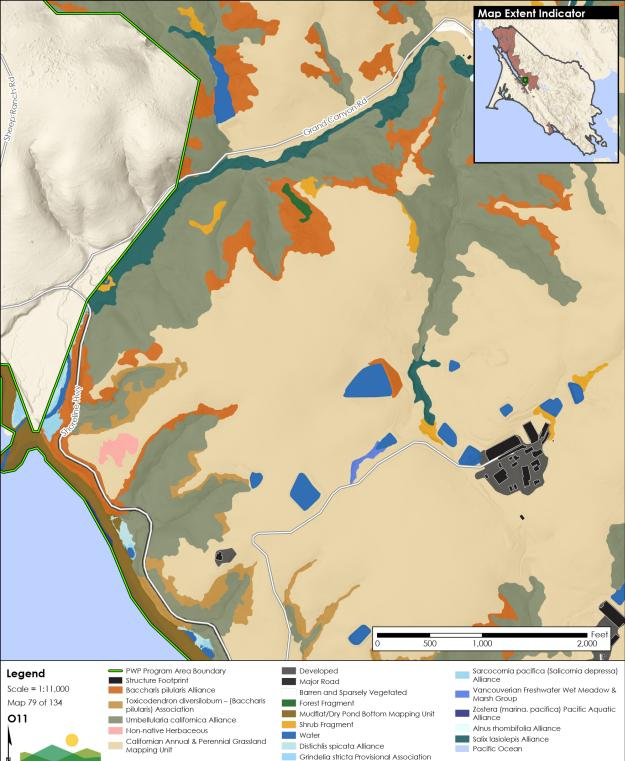
Scale = 1:11,000

Map 76 of 134

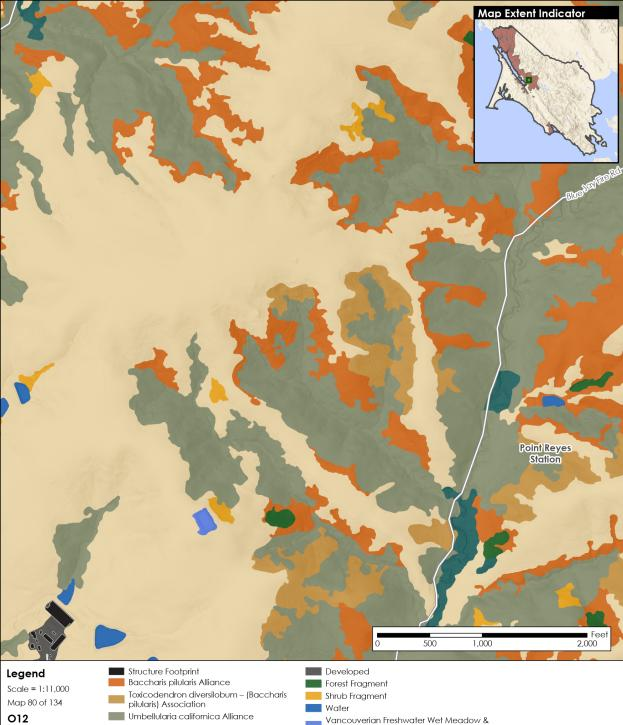
08







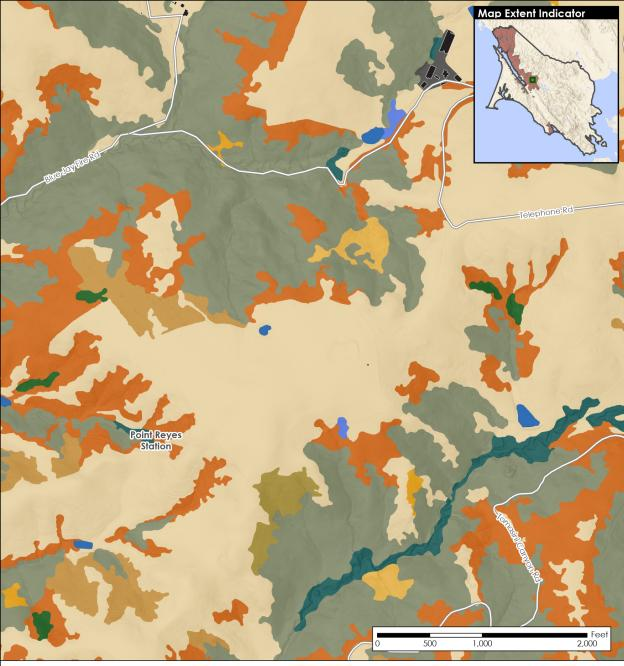




Californian Annual & Perennial Grassland Mapping Unit

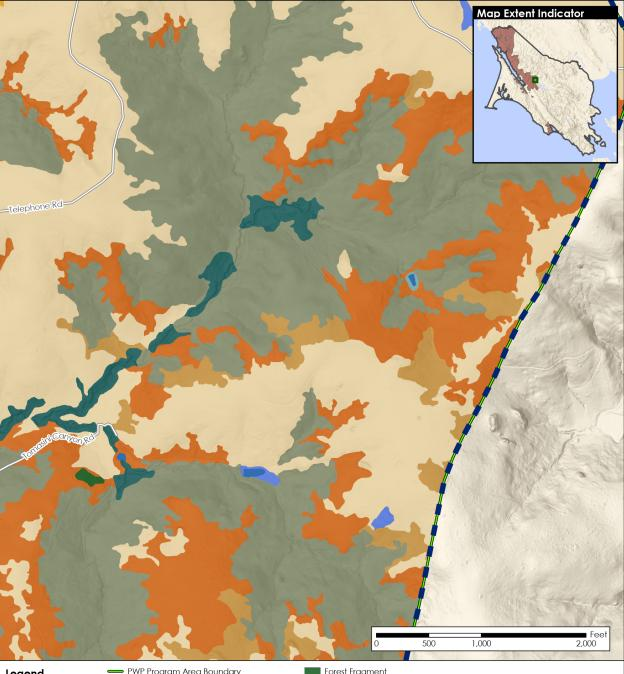
PANORAMA

Marsh Group Salix Iasiolepis Alliance







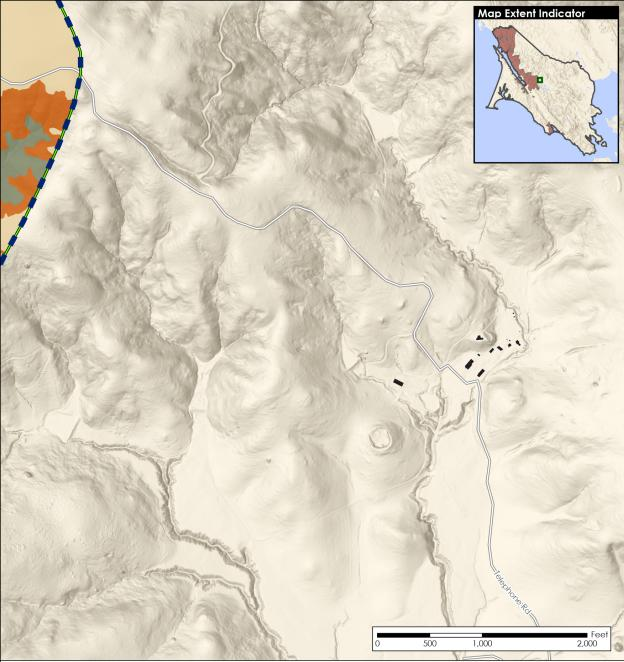







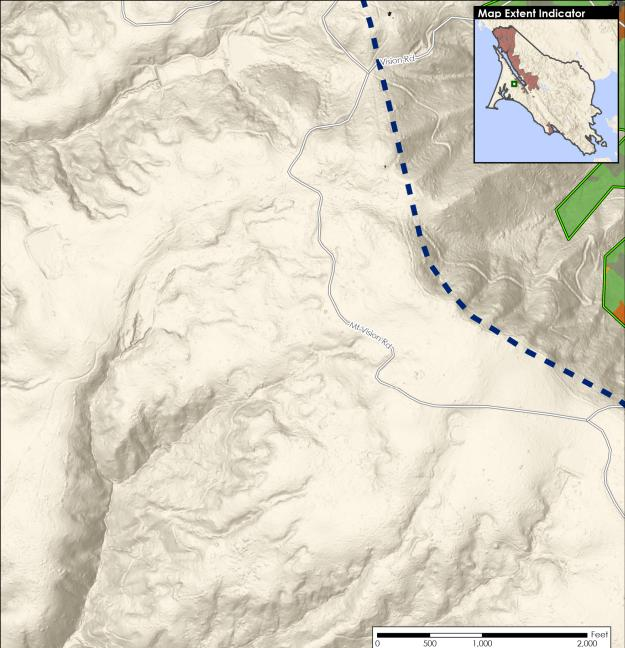


- Forest Fragment
- Shrub Fragment
- Water
  - Arid West Freshwater Marsh Group
- Vancouverian Freshwater Wet Meadow &
- Marsh Group
- Salix lasiolepis Alliance



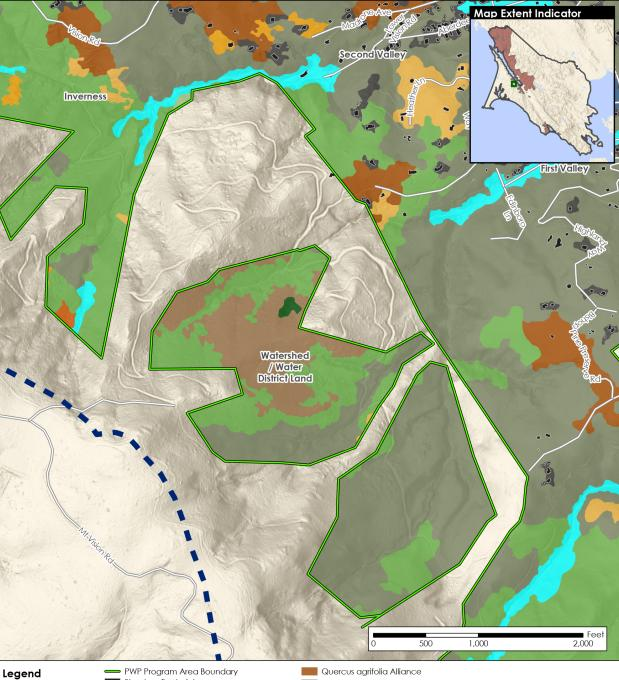


 PWP Program Area Boundary
 Structure Footprint
 California Coastal Zone Boundary
 Baccharis pilularis Alliance
 Umbellularia californica Alliance
 Californian Annual & Perennial Grassland Mapping Unit













Structure Footprint California Coastal Zone Boundary Arctostaphylos glandulosa Alliance Baccharis pilularis Alliance Ceanothus thyrsiflorus Alliance Pinus muricata – Pinus radiata Alliance Arbutus menziesii Alliance

- Umbellularia californica Alliance
- Developed
- Forest Fragment
- Shrub Fragment
- Acer macrophyllum Alnus rubra Alliance <all other values>



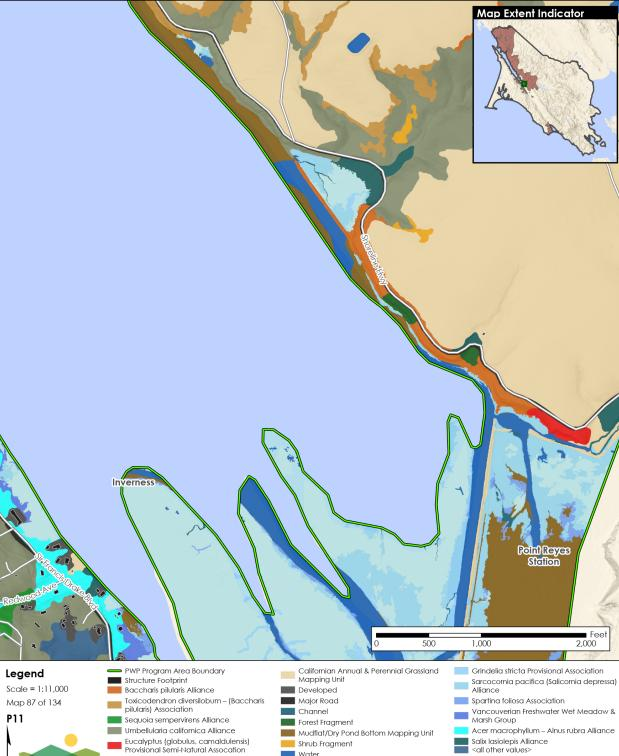







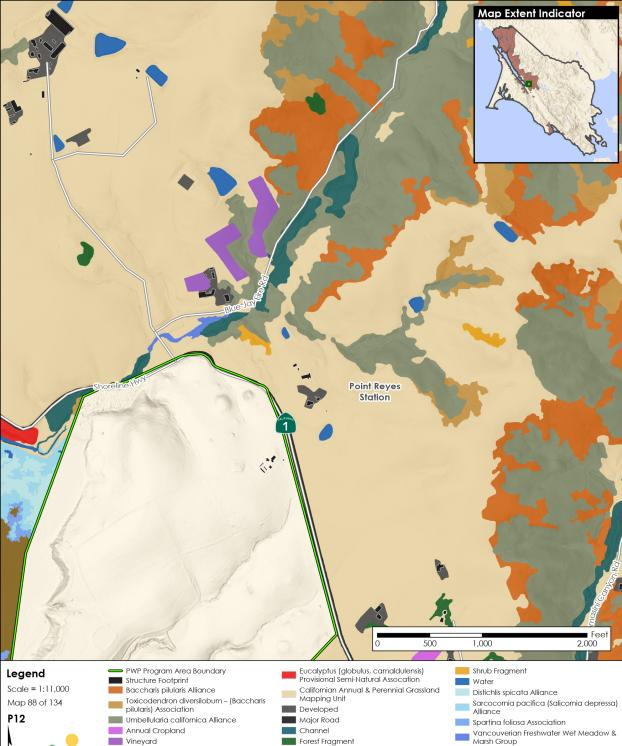
Structure Footprint Ceanothus thyrsiflorus Alliance Pinus muricata – Pinus radiata Alliance Sequoia sempervirens Alliance Quercus agrifolia Alliance Umbellularia californica Alliance Mesembryanthemum spp. – Carpobrotus spp. Semi-Natural Alliance





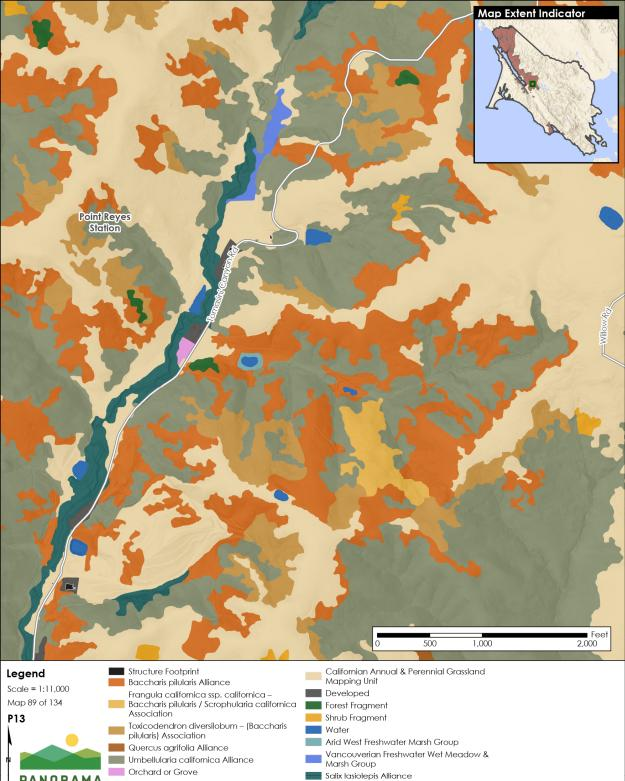




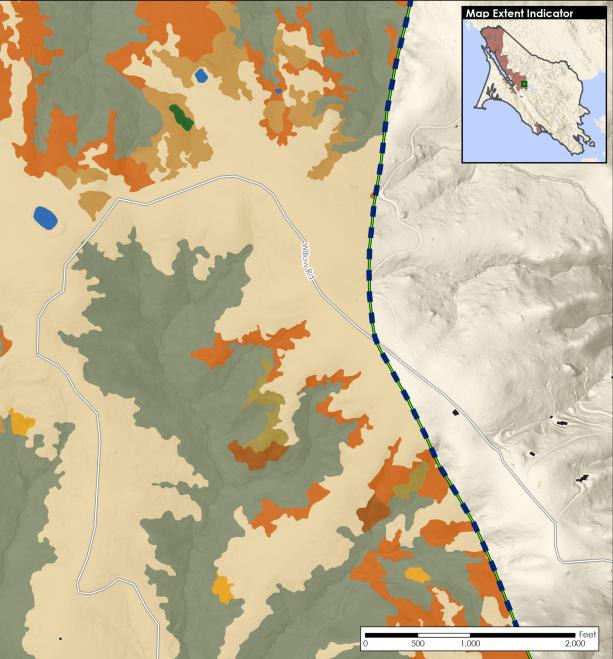








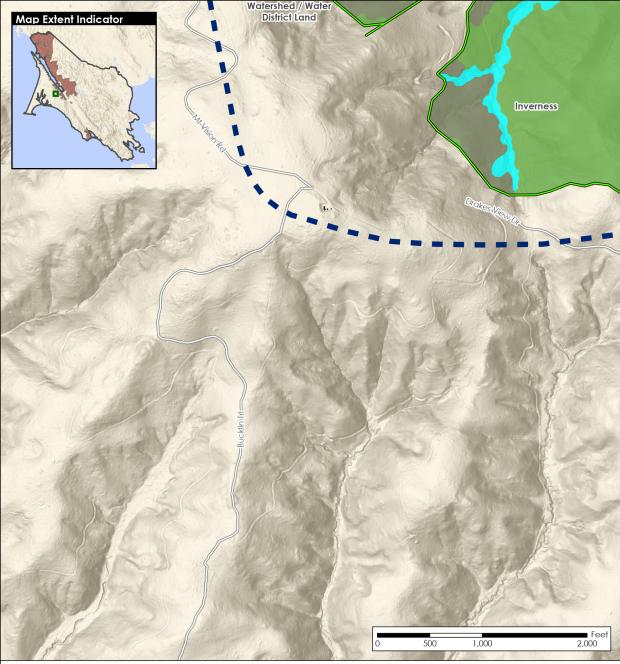
PANORAMA





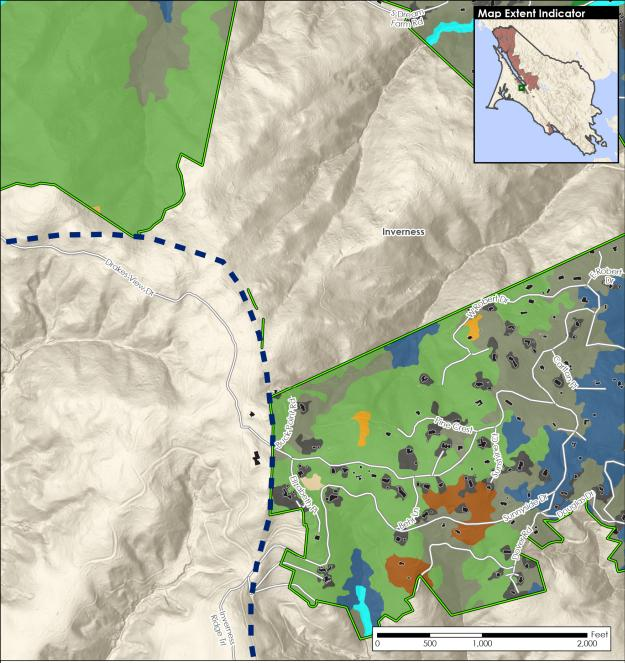
- Quercus agrifolia Alliance
- Umbellularia californica Alliance
  - Californian Annual & Perennial Grassland Mapping Unit


  - Forest Fragment
  - Shrub Fragment
  - Water





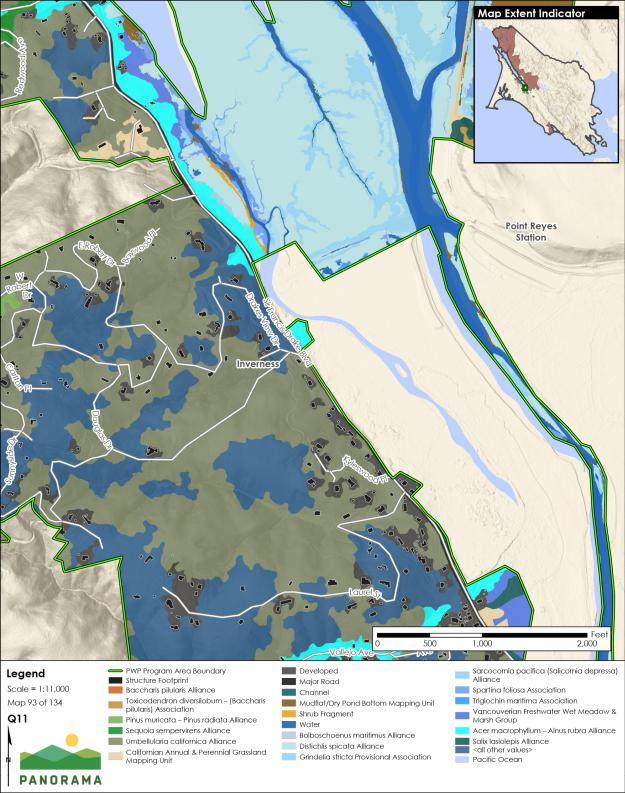


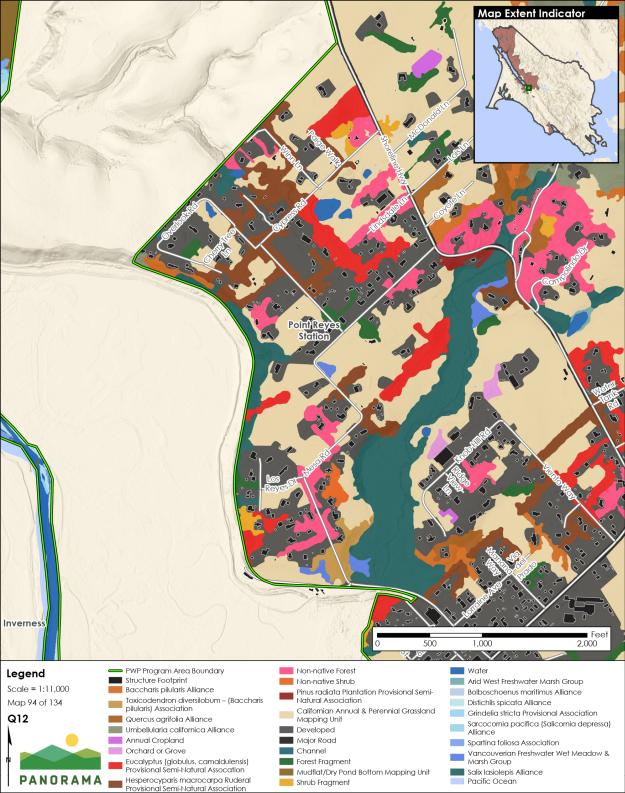


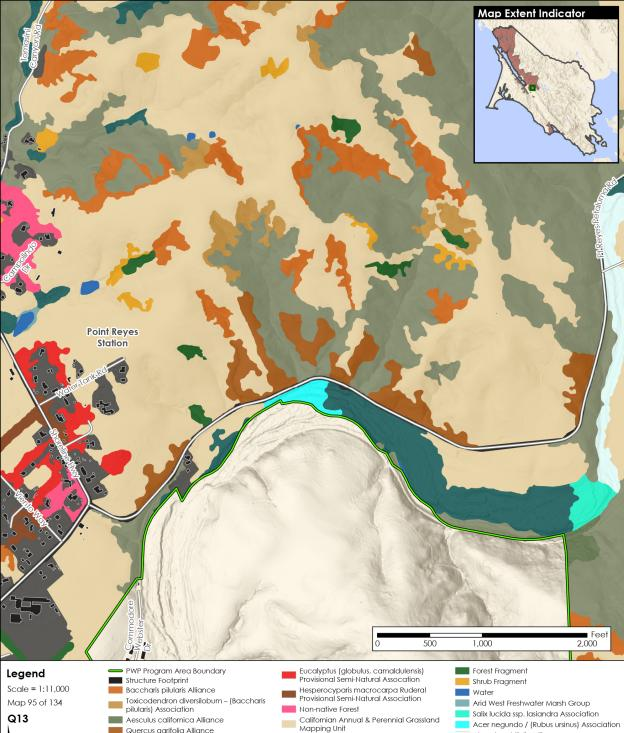




- Umbellularia californica Alliance
  - Californian Annual & Perennial Grassland
  - Mapping Unit
- Developed
- Shrub Fragment
- Acer macrophyllum Alnus rubra Alliance







Developed

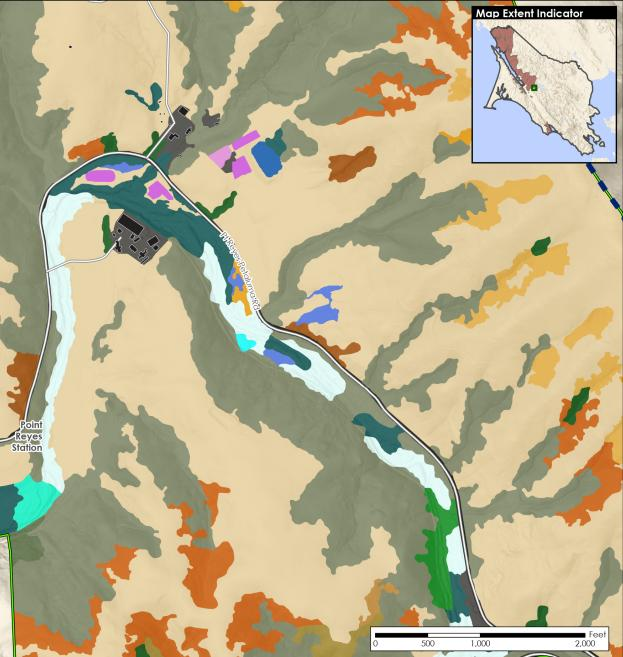
Major Road

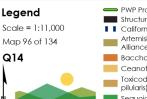
Alnus rhombifolia Alliance

Salix lasiolepis Alliance



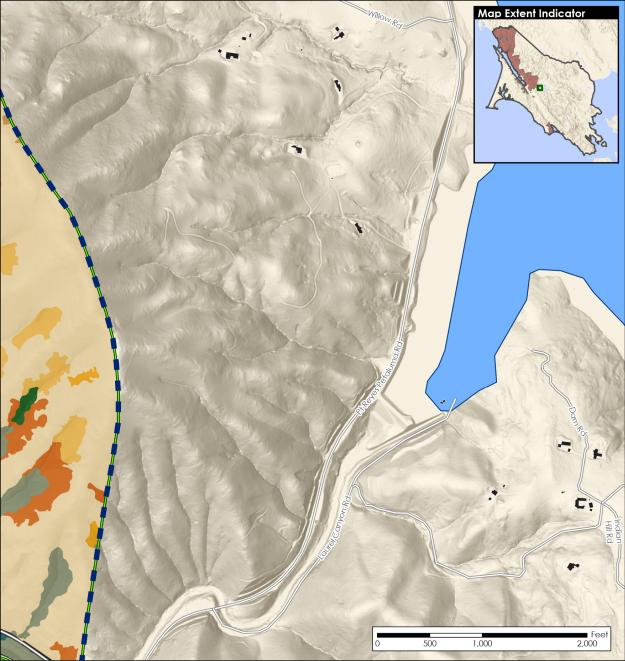







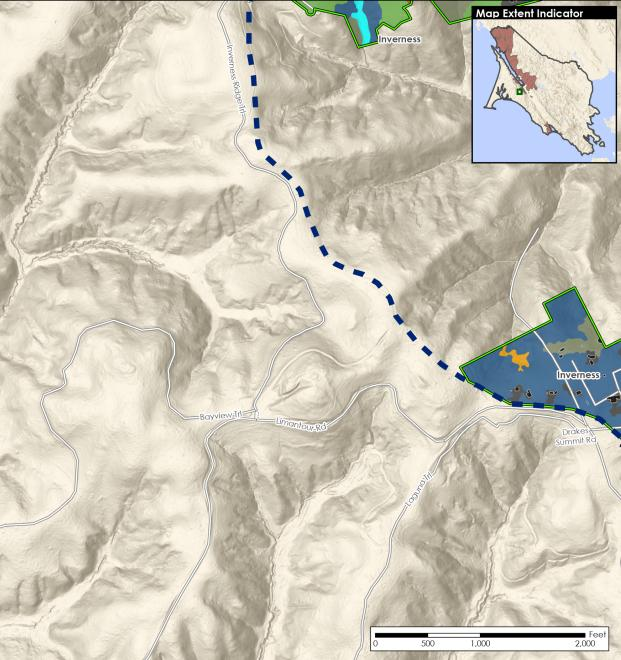


Aesculus californica Alliance Forest Fragment Quercus agrifolia Alliance Shrub Fragment Umbellularia californica Alliance Water Annual Cropland Vancouverian Freshwater Wet Meadow & Marsh Group Orchard or Grove Salix lucida ssp. lasiandra Association Californian Annual & Perennial Grassland Mapping Unit Acer negundo / (Rubus ursinus) Association Developed Alnus rhombifolia Alliance Major Road Salix lasiolepis Alliance

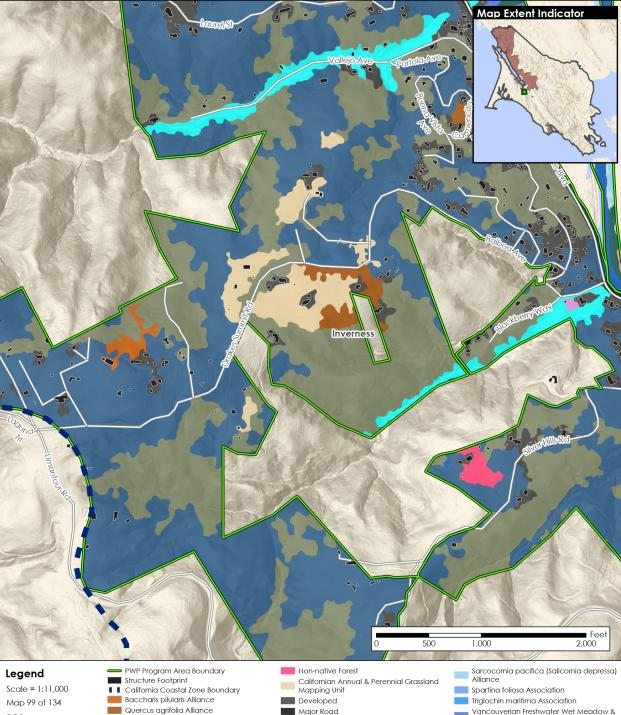












Mudflat/Dry Pond Bottom Mapping Unit

Bolboschoenus maritimus Alliance

Distichlis spicata Alliance

Water

Marsh Group

Salix lasiolepis Alliance

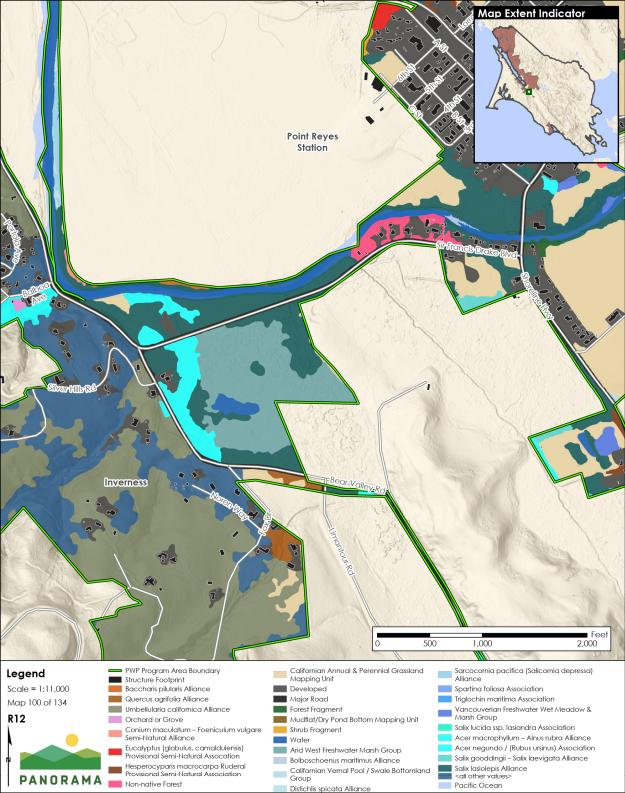
<all other values>

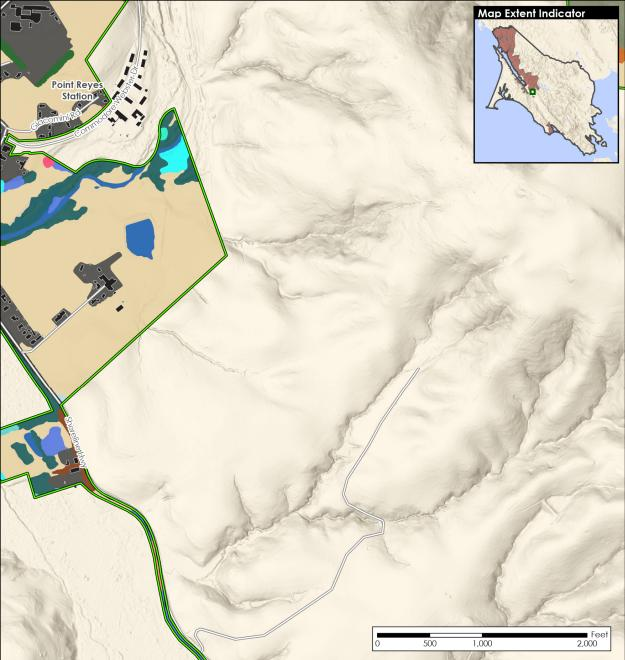
Pacific Ocean

Acer macrophyllum – Alnus rubra Alliance









Californian Annual & Perennial Grassland

Californian Vernal Pool / Swale Bottomland

Mapping Unit

Forest Fragment

Developed

Major Road

Water

Group

Vancouverian Freshwater Wet Meadow &

Acer macrophyllum – Alnus rubra Alliance

Salix gooddingii – Salix laevigata Alliance

Acer negundo / (Rubus ursinus) Association

Salix lucida ssp. lasiandra Association

Marsh Group

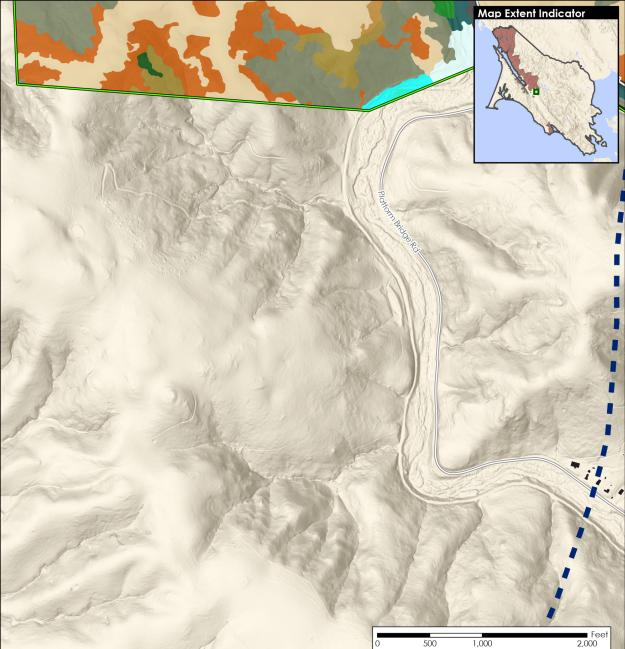
Pacific Ocean

Salix lasiolepis Alliance

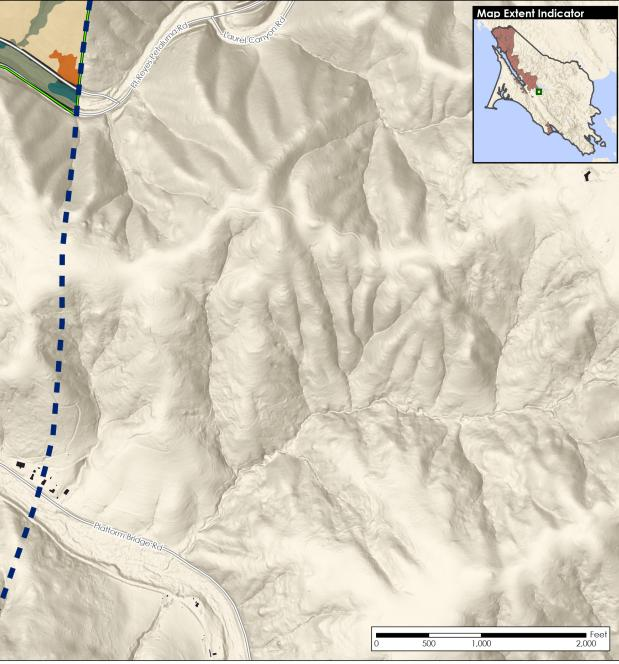




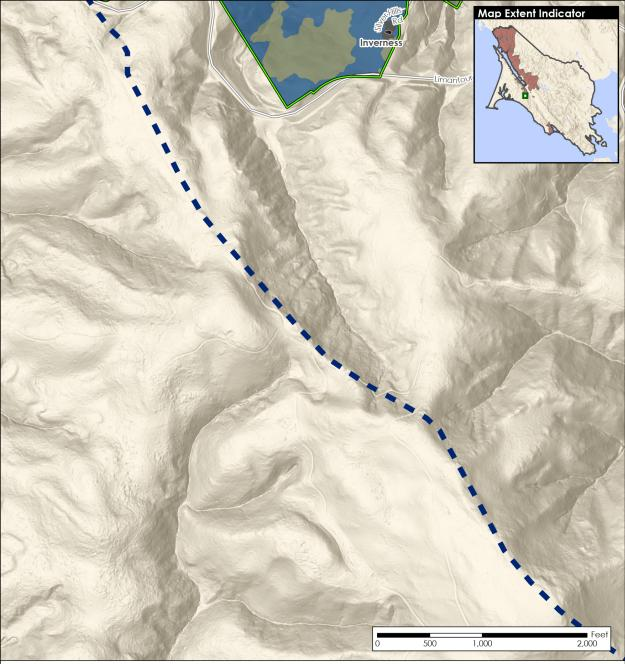




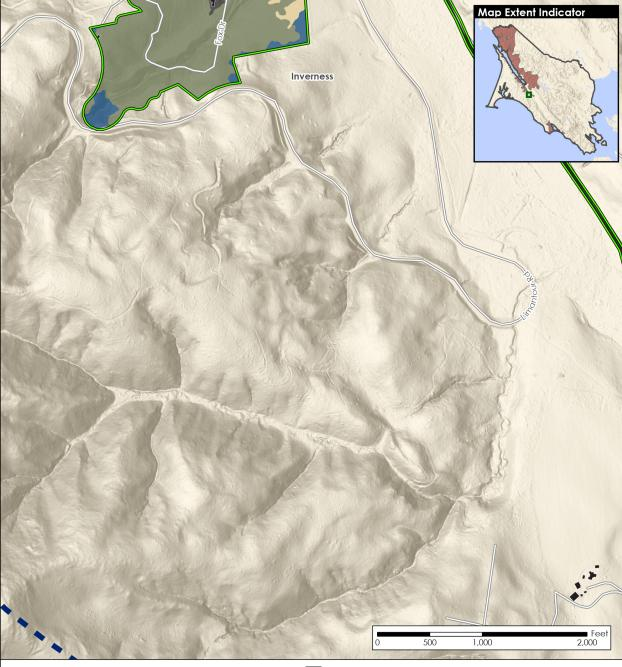












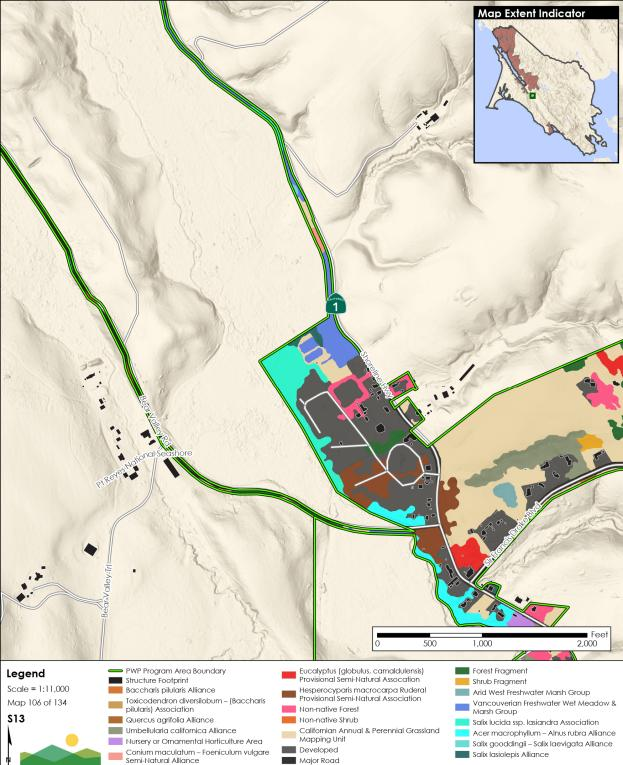


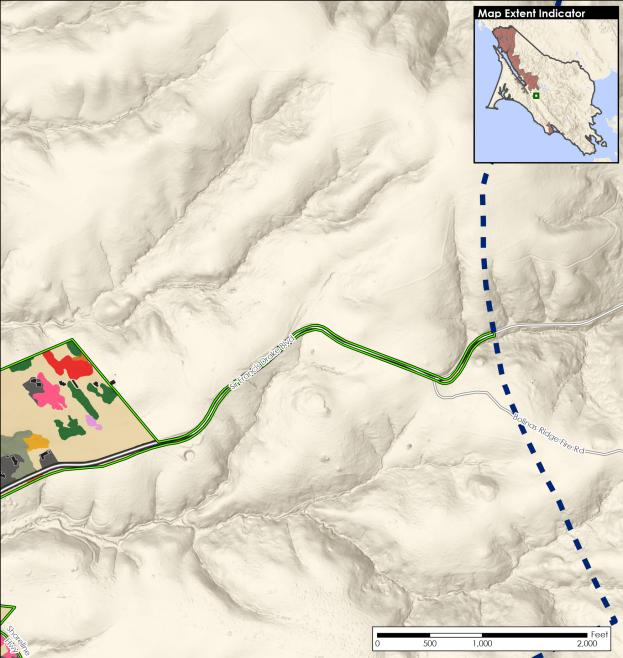




Acer macrophyllum – Alnus rubra Alliance

Salix lasiolepis Alliance <all other values>

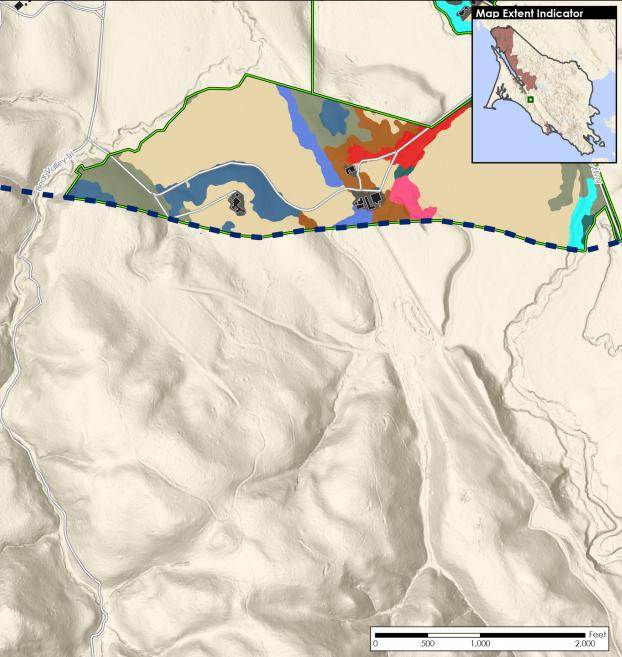












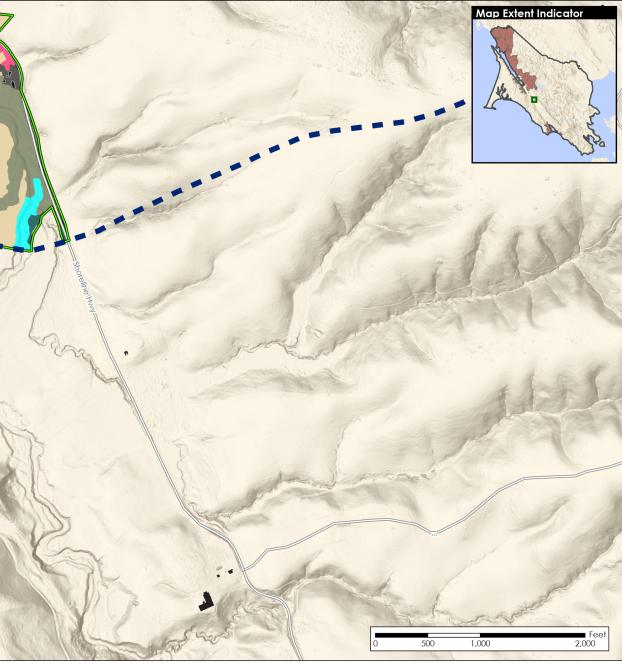


PWP Program Area Boundary Structure Footprint California Coastal Zone Boundary Quercus agrifolia Alliance Umbellularia californica Alliance Nursery or Ornamental Horticulture Area Eucalyptus (globulus, camaldulensis) Provisional Semi-Natural Assocation Hesperocyparis macrocarpa Ruderal Provisional Semi-Natural Association



Salix lasiolepis Alliance

<all other values>



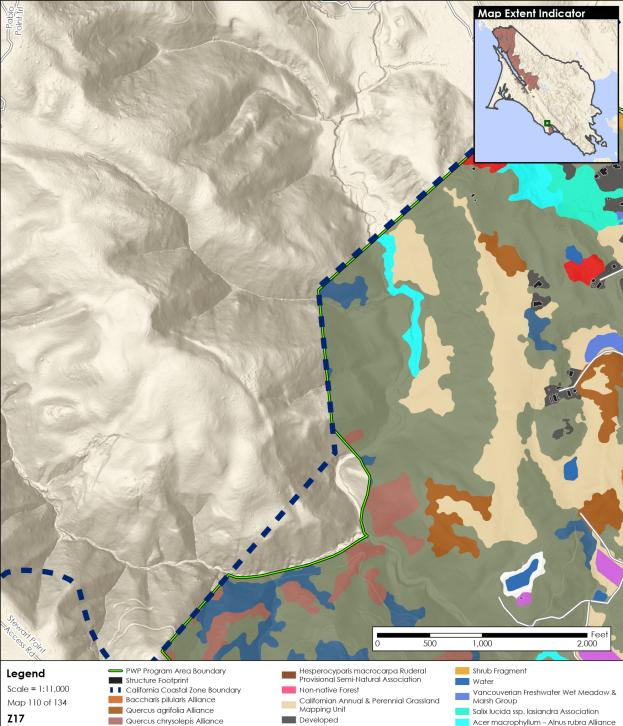






Major Road

- Vancouverian Freshwater Wet Meadow & Marsh Group
- Acer macrophyllum Alnus rubra Alliance Salix Iasiolepis Alliance



Major Road

Forest Fragment

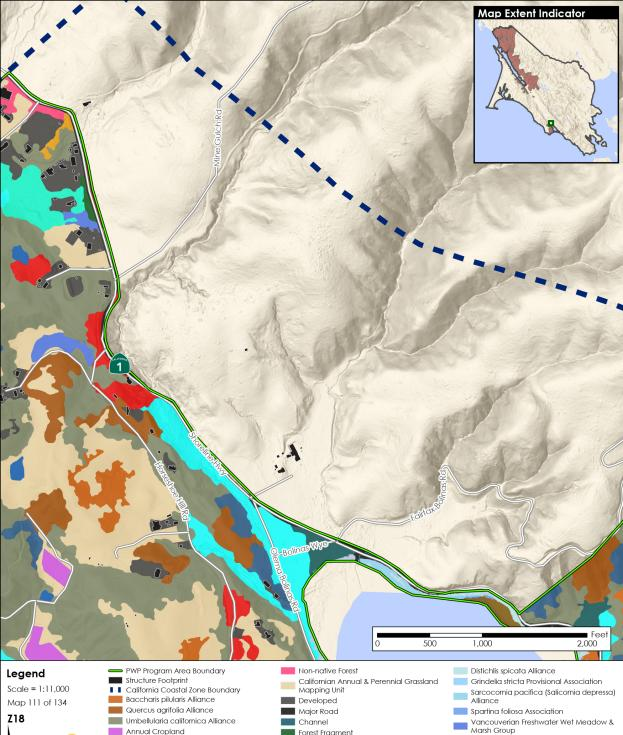
Barren and Sparsely Vegetated

Salix lasiolepis Alliance

<all other values>







Forest Fragment

Shrub Fragment

Water

Mudflat/Dry Pond Bottom Mapping Unit

Arid West Freshwater Marsh Group

Bolboschoenus maritimus Alliance

Salix lucida ssp. lasiandra Association

Salix lasiolepis Alliance

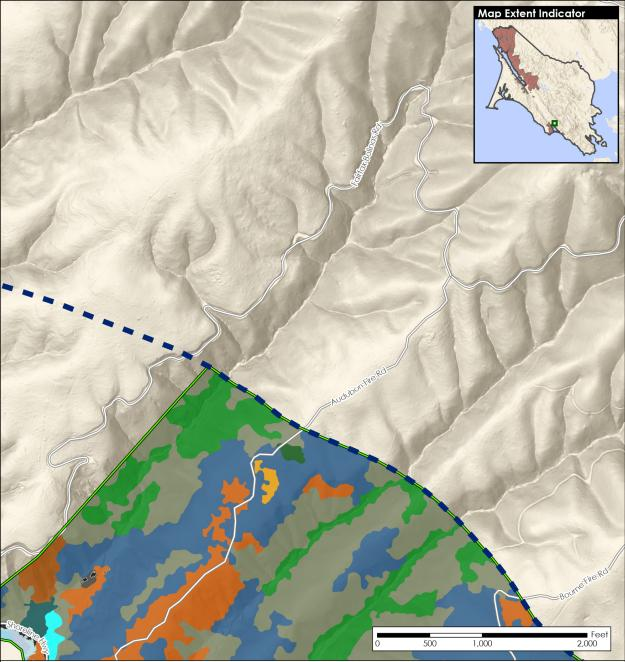
<all other values>

Pacific Ocean

Acer macrophyllum – Alnus rubra Alliance

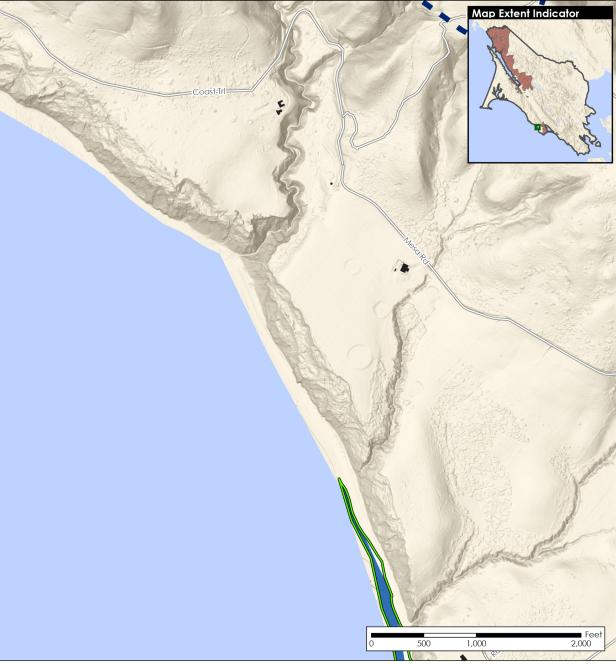










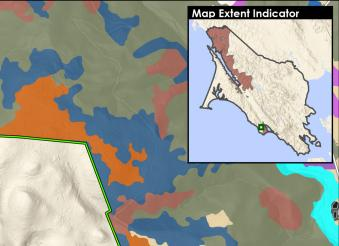








 PWP Program Area Boundary
 Structure Footprint
 California Coastal Zone Boundary Barren and Sparsely Vegetated
 Water
 Pacific Ocean





Severi Petrixeces Rell



METAccessiRd



## Vineyard

Eucalyptus (globulus, camaldulensis) Provisional Semi-Natural Assocation

...

Hesperocyparis macrocarpa Ruderal Provisional Semi-Natural Association

Pinus radiata Plantation Provisional Semi-Natural Association

Californian Annual & Perennial Grassland Mapping Unit

Developed

## Barren and Sparsely Vegetated

Forest Fragment

1,000

- 📕 Shrub Fragment
- Water

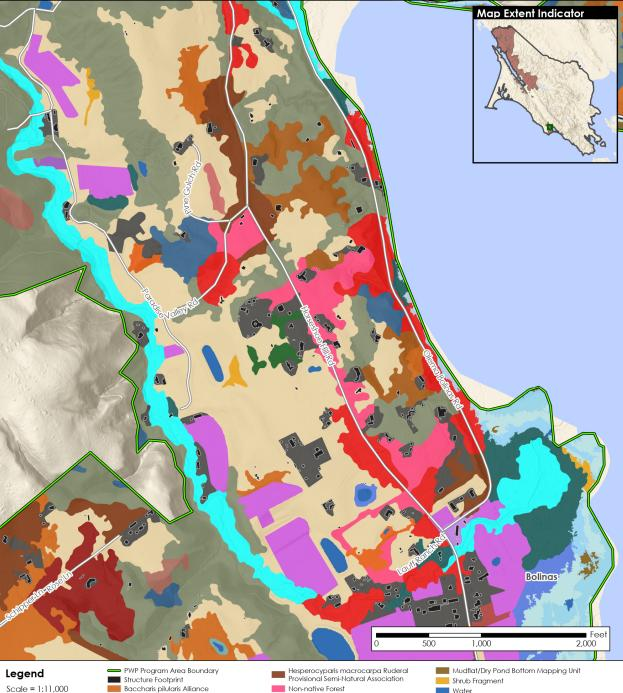
500


- Arid West Freshwater Marsh Group
- Vancouverian Freshwater Wet Meadow & Marsh Group

Feet


2,000

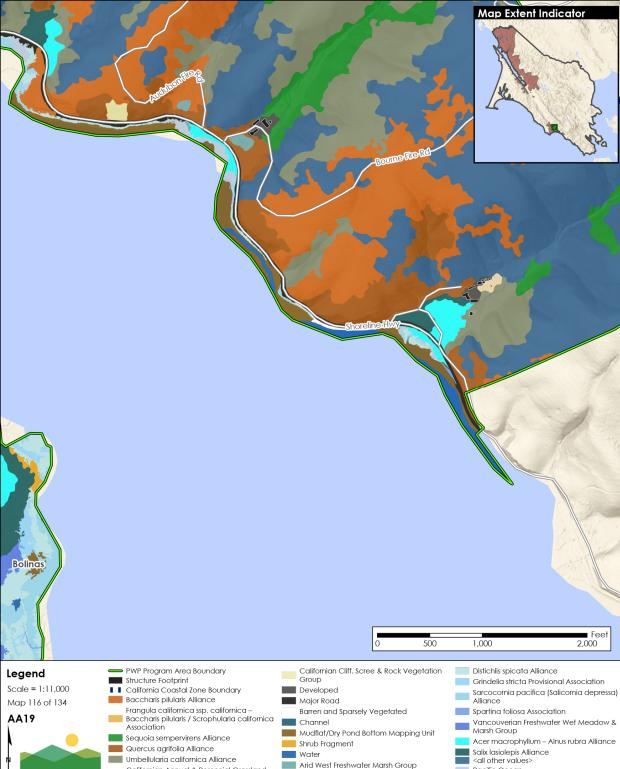
Acer macrophyllum – Alnus rubra Alliance <all other values>





**AA18** 



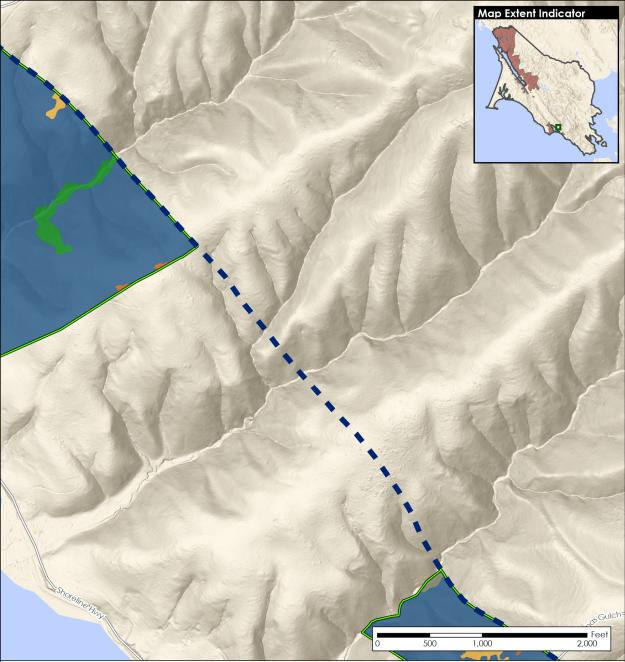


Californian Annual & Perennial Grassland Bolboschoenus maritimus Alliance

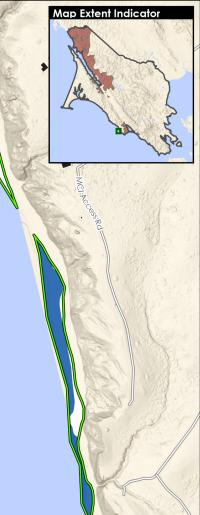
PANORAMA

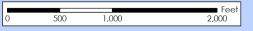
Mapping Unit

Pacific Ocean





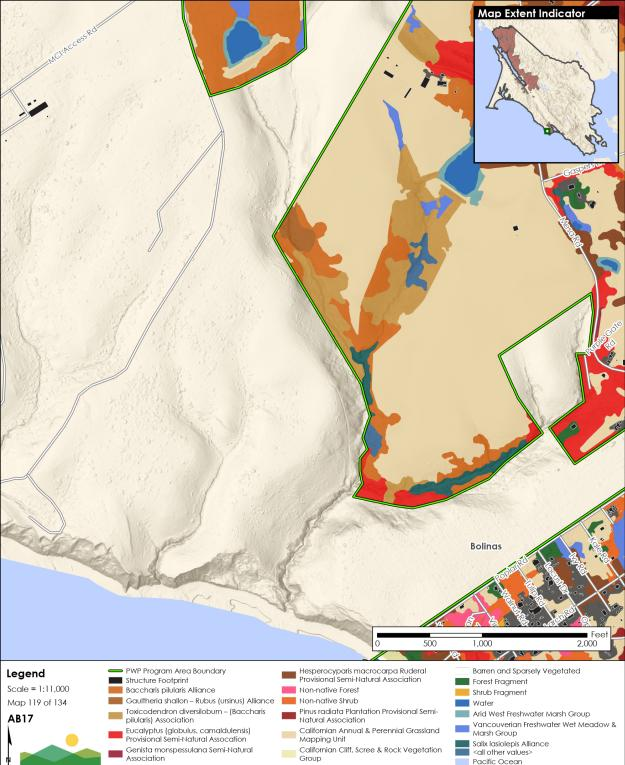








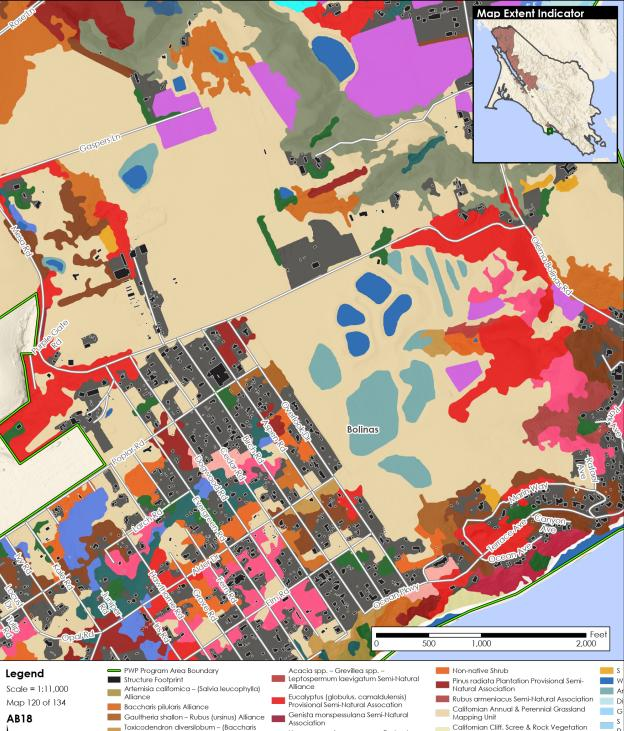
 PWP Program Area Boundary
 Structure Footprint
 Californian Cliff, Scree & Rock Vegetation Group
 Eriophyllum staechadifolium – Erigeron glaucus – Eriogonum latifolium Alliance
 Barren and Sparsely Vegetated
 Water
 Pacific Ocean



Developed










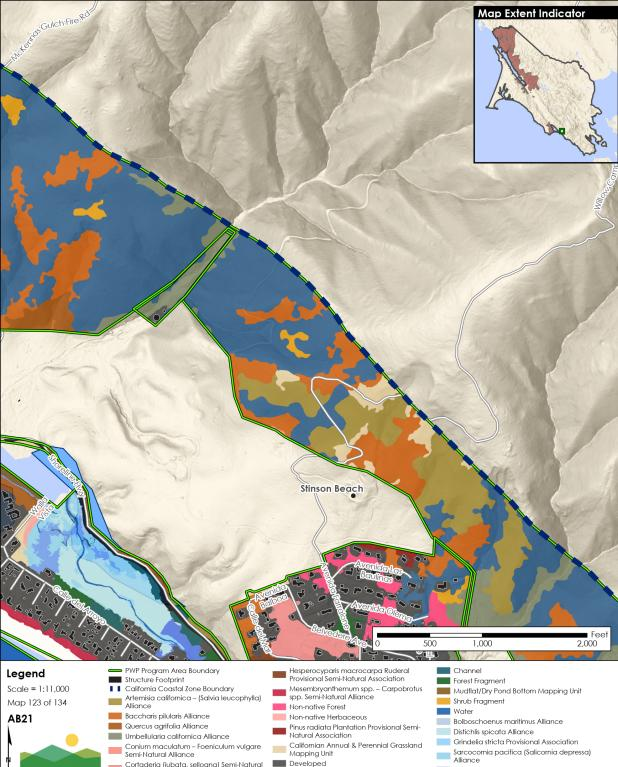












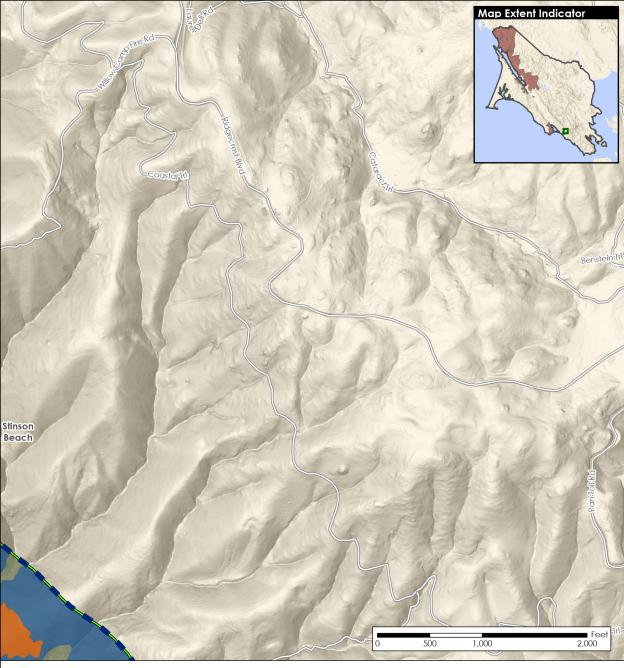
Cortaderia (jubata, selloana) Semi-Natural Alliance

Barren and Sparsely Vegetated

Major Road

Vancouverian Freshwater Wet Meadow & Marsh Group


Spartina foliosa Association



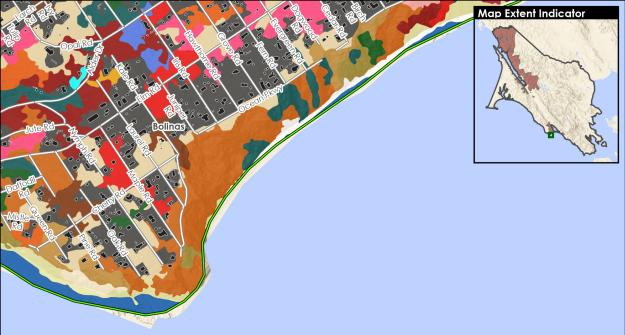
Legend Scale = 1:11,000 Map 124 of 134 AB22

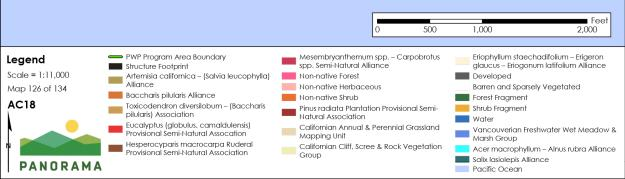
PWP Program Area Boundary
 California Coastal Zone Boundary
 Baccharis pilularis Alliance
 Umbellularia californica Alliance
 <all other values></al>





Bolinas







00 1,000	

0

Feet 2,000

and to the for the



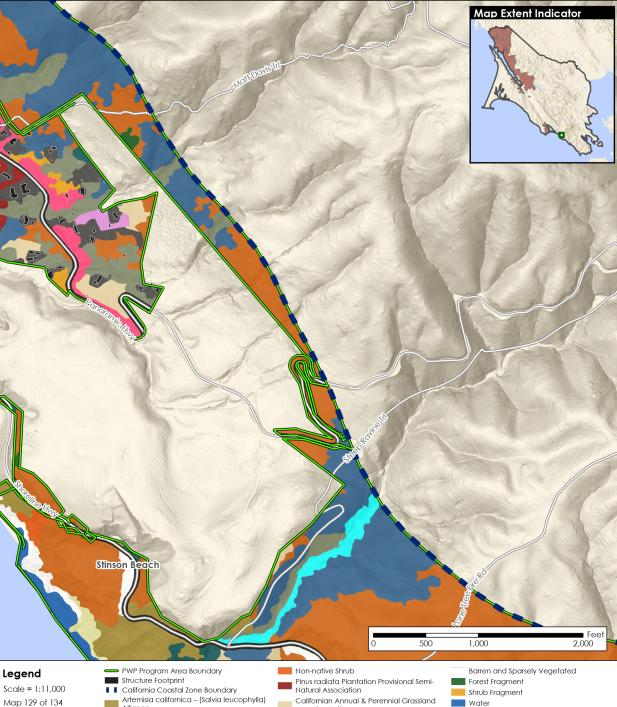
PWP Program Area Boundary
 Structure Footprint
 Mesembryanthemum spp. – Carpobrotus spp. Semi-Natural Alliance
 Developed
 Barren and Sparsely Vegetated
 Forest Fragment
 Water
 Pacific Ocean



Developed

Lake/Reservoir

<sup>&</sup>lt;all other values>









Californian Annual & Perennial Grassiana Mapping Unit Californian Cliff, Scree & Rock Vegetation

Californian Cliff, Scree & Rock Vegetation Group Acer macrophyllum – Alnus rubra Alliance

Salix lasiolepis Alliance

<all other values>

Pacific Ocean


- Developed
- Major Road







**Muir Beach** 





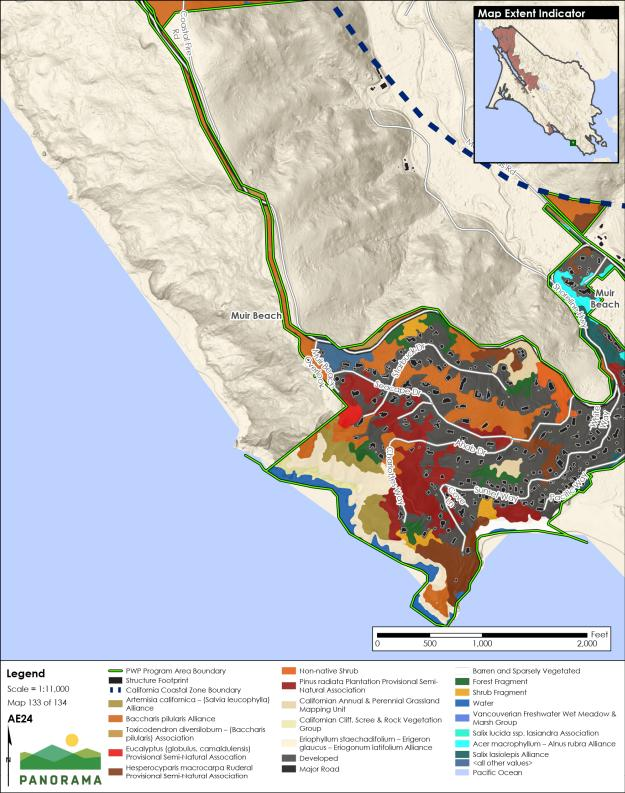
Feet

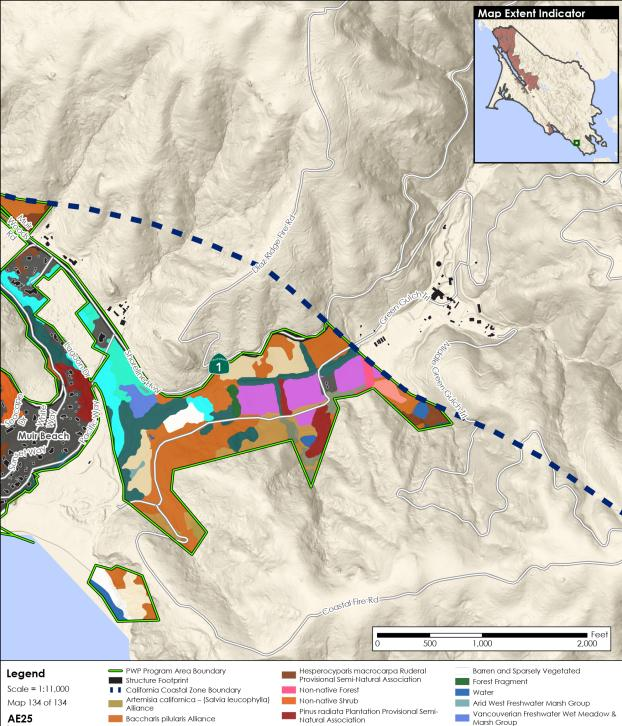
2,000


Muir Beach

Shoreline Hwy









- Californian Annual & Perennial Grassland Mapping Unit
- Eriophyllum staechadifolium Erigeron glaucus – Eriogonum latifolium Alliance

Developed

Major Road

- Pacific Ocean
- Salix lasiolepis Alliance <all other values>

Salix lucida ssp. lasiandra Association

Acer macrophyllum – Alnus rubra Alliance